



March 26, 2008

Kimberly D. Bose, Secretary Federal Energy Regulatory Commission 888 First Street, N. E. Washington, D. C 20426

Re:

Turlock and Modesto Irrigation Districts -

Project No. 2299 -- Article 58 Annual Report for 2007

Dear Secretary Bose:

Enclosed pursuant to Article 58 of the license for Project No. 2299 and Section 15 of the 1995 Don Pedro Project Settlement Agreement is the 2007 Lower Tuolumne River annual report. If you have any questions, please contact Tim Ford at 209-883-8275.

Respectfully submitted,

MODESTO IRRIGATION DISTRICT

Allen Short

General Manager

TURLOCK IRRIGATION DISTRICT

Larry Weis

General Manager



UNITED STATES OF AMERICA BEFORE THE FEDERAL ENERGY REGULATORY COMMISSION

Turlock Irrigation District)	
and)	Project No. 2299
Modesto Irrigation District)	

2007 LOWER TUOLUMNE RIVER ANNUAL REPORT

2007 Annual Summary Report

Exhibits: Spawning runs, Ocean catch, rearing/outmigration data, Delta salvage and survival

Attachment A: Water, Flows, Temperature, and Flow Schedule Correspondence

Attachment B: 2007 Technical Advisory Committee Materials

Report 2007-1: 2007 Spawning Survey Report

Report 2007-2: Spawning Survey Summary Update

Report 2007-3: 2007 Seine/Snorkel Report and Summary Update

Report 2007-4: 2007 Rotary Screw Trap Report

Report 2007-5: Coded-wire Tag Summary Update

Report 2007-6: Flow, Delta Export, Weather, and Water Quality Data Report: 2003-2007

Report 2007-7: 2007 Rainbow Trout Data Summary Report

- FERC PROJECT NO. 2299 –

2007 ANNUAL SUMMARY REPORT

Turlock and Modesto Irrigation Districts

By Tim Ford Aquatic Biologist

1 – Introduction	1
2 - Tuolumne River Technical Advisory Committee (TRTAC)	. 1
3 - Program Goals and Comparative Population Goals	. 1
3.1 - Salmon Population	2
3.2 - Outside Factors	2
3.2.1 - Ocean harvest	2
3.2.3 – Delta issues	3
3.2.3.1 - Salmon salvage and losses at Delta water export facilities	3
3.2.3.2 - Spring smolt survival conditions	
3.2.3.3 – Other Delta issues	
3.3 - ESA Actions	. 5
4 - Flow Schedules and Operations	5
5 - Monitoring Information	. 5
5.1 – Salmon Spawning Escapement	
5.2 - Quality and Condition of Spawning Habitat	. 5
5.3 - Relative Salmon Fry Density/Female Spawners	5
5.4 – Salmon Fry Distribution and Survival	. 6
5.5 - Juvenile Salmon Distribution and Temperature Relationships	. 6
5.6 – Salmon Smolt Survival	. 6
5.7 – Project-related Monitoring	. 7
5.8 - Other Monitoring Information	
6 - Non-Flow Measure Activities In 2007	
7 - Anticipated Non-Flow Measure Activities In 2008	
8 - Other FERC Settlement Agreement Activities	. 8
8.1 - Section 11 - Flood Management	. 8
8.2 - Section 19 – Riparian Habitat and Recreation	
9 - Program Expenses Through 2006	. 8
10 - References	. 8
11 - List of 1992-2007 Technical Reports by Topic	10
Salmon Population Models	10
Salmon Spawning Surveys	
Seine, Snorkel, Fyke Reports and Various Juvenile Salmon Studies	11
Screw Trap Monitoring.	
<u>11</u>	
Fluctuation Assessments	11

Predation Evaluations	12
Smolt Monitoring and Survival Evaluations	12
Fish Community Assessments	12
Invertebrate Reports	13
Delta Salmon Salvage	13
Gravel, Incubation, and Redd Distribution Studies	13
Water Temperature and Water Quality	13
IFIM Assessment	14
Flow and Delta Exports	14
Restoration, Project Monitoring, and Mapping	14
General Monitoring Information	14

Exhibits:

- 1. Spawning run estimates
- 2. Ocean catch and harvest rate data
- 3. 2007 Basin flow and salmon rearing/outmigration data
- 4. Delta export and salmon salvage data

Attachment A: Water, Flows, Temperature, and Flow Schedule Correspondence

Attachment B: 2007 Technical Advisory Committee Materials

General List of Acronym and Abbreviations

ACOE Army Corps of Engineers

AF acre-feet, a measure of water volume

AFRP Anadromous Fish Restoration Program (part of USFWS)

AMF Adaptive Management Forum

AT air temperature

BAWSCA Bay Area Water Supply and Conservation Agency
CALFED now known as California Bay-Delta Authority

CBDA California Bay-Delta Authority
CCSF City and County of San Francisco
CDEC California Data Exchange Center
CDRR combined differential recovery rate

cfs cubic feet per second, a measure of flow rate

CRRF California Rivers Restoration Fund

CSPA California Sportfishing Protection Alliance

CWT coded wire tag

CVP Central Valley Project

CY cubic yard

CDFG or DFG California Department of Fish and Game

DPS distinct population segment
DWR Department of Water Resources

ESA Endangered Species Act

ESU evolutionarily significant unit

FERC Federal Energy Regulatory Commission

FL fork length

FOT Friends of the Tuolumne

FSA Don Pedro Project 1995 FERC Settlement Agreement

FWS see USFWS

HORB Head of Old River Barrier

HRI harvest rate index

IEP Interagency Ecological Program

IFIM Instream flow incremental methodology

mm millimeter

M&T McBain and Trush (consultants)
MID Modesto Irrigation District
NHI Natural Heritage Institute

NMFS National Marine Fisheries Service

NOAA Fisheries also National Marine Fisheries Service NRCS Natural Resources Conservation Service

NWS National Weather Service

ORNL Oak Ridge National Laboratory

PFMC Pacific Fishery Management Council

R(<u>letter and/or #)</u> specific riffle (location identifier, e.g. RA7 is Riffle A7)

RM river mile

RST rotary screw trap SJR San Joaquin River

SJRA San Joaquin River Agreement

SRP Special Run/Pool (mined area of river, usually with #, e.g. SRP 9)

SWP State Water Project

SWS Stillwater Sciences (consultants)

TID Turlock Irrigation District
TRE Tuolumne River Expeditions

TRPT or TRT

Tuolumne River Preservation Trust (also as Tuolumne River

Trust)

TRTAC Tuolumne River Technical Advisory Committee

USFWS United States Fish and Wildlife Service

USGS United States Geological Survey
VAMP Vernalis Adaptive Management Plan

WT water temperature

WY Water Year

1 – Introduction

This is the 12th annual report to the Federal Energy Regulatory Commission (FERC) pursuant to Article 58 of the July 31,1996 Order on FERC Project License 2299 and the 1995 Don Pedro Project FERC Settlement Agreement (FSA).

This report covers the 2007 calendar year and contains:

- (1) A summary of 2007 TRTAC/FSA/FERC Order activities
- (2) A review of fishery and habitat conditions and related information
- (3) Technical reports on monitoring and restoration, including several reports with long-term updates.

An eight volume report (20-Year Report) pursuant to Article 39 of the License issued in 1964, covering the first 20 years of Project operation which began in 1971, was filed in 1992 and included 28 technical reports. The first in the current series of Article 58 Annual Reports, the 1996 Annual Report, consisted of seven volumes with 14 technical reports that included information for the 1992-96 period as well as other material not contained in the 20-Year Report. An updated listing of Article 39 and Article 58 technical reports filed from 1992 to present is at the end of this annual report (see #11 below).

The Article 58 reporting requirement also required a summary report to be filed by 01Apr2005 and that report (2005 Ten Year Summary Report) was filed in March 2005. Since then, numerous filings have been made with FERC by various parties as part of follow-up to that report, including a July 2006 FERC Public Meeting held in Sacramento, CA. FERC staff requested in December 2006 that the Districts submit a monitoring study plan and that study plan was filed in March 2007. Another public meeting was held by FERC in August 2007.

2 - Tuolumne River Technical Advisory Committee (TRTAC)

The TRTAC is a key element in implementing the 1996 FERC Order and the FSA. The TRTAC meets at least quarterly and provides an important coordination function on monitoring activities, data exchange, habitat restoration, and flow operations. Four TRTAC meetings were held in 2007: 08Mar, 14Jun, 13Sep, and 13Dec.

<u>Attachment B</u> contains the 2007 TRTAC materials. The website (http://tuolumnerivertac.com/) is used for posting various TRTAC items (documents, reports, correspondence, meeting materials, etc.) and related information.

3 - Program Goals and Comparative Population Goals

FSA Section 8, the Strategy for Salmon Recovery, set forth the Tuolumne River Chinook Salmon Program goals as (1) increase naturally occurring salmon populations; (2) protect any remaining genetic distinction; and (3) increase salmon habitat in the Tuolumne River. The program is to employ flow and non-flow measures and an adaptive management strategy.

FSA Section 9 recognized that many factors affecting the Tuolumne salmon population were beyond the control of the FSA participants. Thus the FSA established narrative goals: "(1) Improvements in smolt survival and successful escapement in the Tuolumne River; (2) increase in naturally reproducing Chinook salmon in this subbasin; (3) barring events outside the control of the participants to the settlement, by 2005 the salmon population should be at levels where there is some resiliency so that some of the management measures described herein may be tested, on an experimental basis."

Longer term background in this annual report is provided in <u>Reports 2007-2, 3, 4, and 5</u>, and in other sections to further gauge progress of implementing the FSA strategy and meeting the FSA goals.

3.1 - Salmon Population

The preliminary 2007 Tuolumne fall-run Chinook population estimate by CDFG (Report 2007-1), using an adjusted Petersen formula, was 211 salmon, a decrease from the 625 estimated for the 2006 run (Exhibit 1) and the lowest number since 1992. There were no CWT salmon found in the carcass survey, suggesting that few, if any, survived to spawn as 3-year olds from the 2005 CWT study releases made at 4,000 cfs by CDFG. This is despite the CWT study result that indicated high relative survival within the Tuolumne River based on the inland smolt recoveries (Report 2007-5).

Initial run estimates were also much lower in 2007 for other SJR tributaries: the Stanislaus River was 405 (down from the 3,020 weir count in 2006) and the Merced River (river and hatchery combined) was 573 (down from 2,150 in 2006). The combined 3-river estimate was about 1,190 as compared to about 5,800 in 2006, and the lowest total since 1991.

Numbers of fall-run salmon for the entire Central Valley were likewise much lower with a preliminary estimate of just 90,400 as compared to 276,500 in 2006 (Exhibit 1). That number is less than the lower management target of 122,000 for the Sacramento River system and may lead to a total closure of commercial and sport salmon fisheries for California in 2007. In addition, very few salmon were estimated to be 2-year olds in Central Valley runs, indicating that numbers in 2008 runs will also be low, even if there is no harvest allowed.

3.2 - Outside Factors

The FSA (Section 10) recognized there are factors outside the control of the Districts and beyond the Tuolumne River that affect the Chinook salmon population, including juvenile survival issues in the Delta related to water export operations and other factors, and ocean salmon harvest. Other outside influences, such as overall ocean conditions and San Joaquin River/Delta water quality, including periods of low dissolved oxygen levels near Stockton during fall adult migration, can also affect the salmon populations.

3.2.1 - Ocean harvest

Preliminary 2007 ocean harvest and Central Valley escapement (spawning run) data are available from the Pacific Fishery Management Council (PFMC 2008). The PFMC reported a 2007 ocean catch (combined commercial troll and sport harvest) of 111,600 Chinook salmon landed south of Pt. Arena, similar to the 124,800 in 2006. However, the estimated 2007 Central Valley total "adult" escapement (for all Chinook runs and hatchery returns) of 120,400 salmon was much lower than the 310,100 salmon estimated for 2006, leading to the present crisis for salmon management and the fishing industry.

The total 2007 Central Valley Abundance Index, comprising the sum of catch and "adult" (estimated age 3+ salmon) escapement, of 232,000 was lower than in 2006 (434,900). The 2007 catch and escapement values resulted in an estimated Central Valley "Harvest Rate Index" (HRI) of 48%, much higher than the 29% of 2006. Graphs of PFMC data are in Exhibit 2.

3.2.2 – Ocean conditions

Central Valley Chinook salmon spend the majority of their lives in the eastern Pacific Ocean and the influence of ocean conditions on growth and survival is widely recognized (Williams, 2006). Temperature, upwelling, and general productivity of the Northern California Current from year to year varies considerably. Peterson et al. (2006) reported that 2004 indicators were mostly poor. Collectively, the ocean ecosystem indicators for salmon were considered uniformly poor in 2005 and poor to intermediate in 2006

(http://www.nwfsc.noaa.gov/research/divisions/fed/oeip/g-forecast.cfm).

The widespread stock collapse of California salmon populations is considered, at least in part, a direct result of the prior unfavorable ocean conditions that appear to have impacted multiple brood years. Further analysis of factors associated with the salmon decline is ongoing by researchers and agency scientists on the West Coast.

3.2.3 – Delta issues

3.2.3.1 - Salmon salvage and losses at Delta water export facilities

Exhibit 4 contains the 2007 State (SWP) and Federal (CVP) delta water export facility salmon salvage and loss information. Natural/unmarked salmon salvage and losses for Jan-Jun at the facilities were much lower in 2007, with combined facility estimates for Jan-Jun of about 8,000 salmon salvaged and about 11,500 in losses (vs. about 40,000 and 58,000 respectively in 2006). The reported numbers do not include associated indirect losses within the Delta, plus the salvage loss estimates for fry (mostly in Jan-Mar) may be inherently low due to reduced screening efficiency. It is not certain how many of these salmon were from the San Joaquin basin as there is presently no attribution to specific origins. However, comparison of salmon size and timing with tributary and mainstem seine, screw trap, and trawl catch data indicate the potential interception of San Joaquin basin salmon at the facilities (Exhibit 3).

Salmon <50mm (fry) were largely absent at the facilities from January to late March. There was a dominant salvage of larger juveniles/smolts (75-110 mm) from April through mid June. Weekly density (combined salvage and loss/1000 AF) was highest in mid April at the CVP and

in mid April and early June at the SWP. Weekly salvage and loss numbers were also highest in mid April at the CVP and at the SWP at a time when exports were much higher than the flow in the SJR (Exhibit 4). None of the CWT salmon smolts released in the Merced River were recovered in the salvage sampling program.

3.2.3.2 - Spring smolt survival conditions

The San Joaquin River Agreement (SJRA) and the Vernalis Adaptive Management Plan (VAMP) are elements for meeting the objectives of the 1995 State Water Resources Control Board (SWRCB) Bay-Delta Water Quality Control Plan over a 12 year period beginning in 2000, pursuant to SWRCB Decision 1641. The program includes a 31-day period, usually from mid-Apr to mid-May, with an experimental combination of salmon protective measures: specified San Joaquin River flows at Vernalis, Head of Old River Barrier (HORB), and reduced State and Federal delta exports. The Tuolumne River outmigration pulse volume has been mostly scheduled to coincide with the VAMP period, accounting for a 2-day lead time for flows from La Grange to be at Vernalis, and to provide transition days to and from base flows. An additional Tuolumne River spring pulse flow volume of up to 22,000 acre-feet (AF) from TID/MID, supplemental to FERC pulse allocations, can be required under the SJRA to help meet target flows at Vernalis. Other pulse flow may be added to the Tuolumne River through a water sharing arrangement with other parties to the SJRA, as was the case in 2007.

As reported in SJRGA 2008, the 2007 VAMP implementation had a HORB installed and the designated VAMP period was 22Apr-22May. Average combined state and federal water export rate was 1,486 cfs and average Vernalis flow was 3,263 cfs, similar to 2002-2004 conditions.

The smolt evaluations used a total of about 1000 hatchery smolts with implanted acoustic transmitters. There were 2 primary study periods with about 100 smolts released at 5 locations in each. Those salmon were tracked with the use of ten stationary receivers and a mobile receiver. The study results were incomplete due to some mechanical failures, but in general indicated higher mortality at several locations, including the vicinity of the Head of Old River, near the intake of the CVP facilities, in the SWP Clifton Court Forebay, and especially near Stockton's wastewater treatment plant. Predation was likely a direct mechanism of mortality in some cases, although there may have been other factors involved near Stockton. Such details were previously not available using the CWT methodology; however overall survival through the Delta could not be obtained due to the absence of receivers at Jersey Point or Chipps Island.

3.2.3.3 – Other Delta issues

There are several other major recognized issues of concern for salmon in the Delta region. Water quality issues, from toxicants in general to low dissolved oxygen in the Stockton Deep Water Ship Channel, are being reviewed or addressed by various agencies. In addition, the recent years of low SJR smolt survival in VAMP studies also corresponds to a general decline reported in several other delta fish species, referred to as the Pelagic Organism Decline or POD, which continues to be extensively investigated by CALFED agencies and other researchers (Baxter et al. 2008). There are also reductions in delta exports being implemented under court order in 2008 to reduce "take" of one of the listed species, the delta smelt.

3.3 - ESA Actions

NMFS first determined "threatened" status for anadromous forms of rainbow trout (steelhead), Oncorhynchus mykiss, in the California Central Valley ESU in 1998. A court ruling in 2004 identified that NMFS had to reinstate a proper listing. NMFS issued the final rule of a new "threatened" determination using a DPS policy (not the former ESU policy) in Jan2006. A new legal case opposing the NMFS relisting was filed in Apr2006 - that case is still pending.

4 - Flow Schedules and Operations

Calendar year 2007 included Article 37 minimum flow and pulse flow requirements spanning the 2006-2007 and 2007-2008 "fish flow years", which are usually from 15Apr-14Apr. Attachment A contains the primary FERC flow schedule correspondence. The 2007-2008 "fish flow year" had the lowest annual Article 37 flow requirement (115,836 AF) and was the first Median Critical year since the 1996 Order.

The 2007 calendar year included part of the 2007 and 2008 "water years (WY)" which run from Oct-Sep. WY2007 (Oct2006-Sep2007) Tuolumne River preliminary computed natural runoff was 45% of the long-term average. The 2007 San Joaquin Basin 60-20-20 Water Supply Index was 1.958 – a Median Critical Year in the Article 37 classification. The daily average computed natural flow, actual La Grange flow, and FERC flow schedules for WY2007/2008 are graphed in Attachment A. Actual flows at other SJR basin locations, Don Pedro Reservoir storage, and snow and precipitation data are included as well.

For the first time since the 1996 Order, there was no fall (attraction) pulse flow scheduled and that was in accordance with the Median Critical year type of 2007.

5 - Monitoring Information

License 2299 Article 58 and FSA Section 13 listed several monitoring elements as follows:

5.1 – Salmon Spawning Escapement

The California Department of Fish and Game (CDFG) conducted the fall spawning survey. Report 2007-1 contains the CDFG 2007 report and Report 2007-2 updates the long-term summary and trends – the recent estimates are in Section 3.1 above.

5.2 - Quality and Condition of Spawning Habitat

No work was conducted in 2007.

5.3 - Relative Salmon Fry Density/Female Spawners

Tuolumne River peak salmon fry density from seining in 2007 was similar in timing (Feb) to 2002-2006, but was very low overall (Report 2007-3). Both the peak and average fry density for the mid-Jan to mid-Mar period was typical for the low number of female spawners. It was estimated there were about 200 juvenile salmon (fry to smolts) that passed the Waterford screw trap site per female spawner (Report 2007-4).

5.4 – Salmon Fry Distribution and Survival

There was no catch of salmon fry (\leq 50 mm) or larger juveniles below RM 24 by seining. Highest densities of seine-caught fry were in the spawning reach down to RM 31.6 (Report 2007-3). Fry capture at the Waterford screw trap (RM 30) occurred from mid-Jan through March with an estimated passage of about 20,500 for that life stage; estimated peak passage was in mid-Feb associated with a storm event (Report 2007-4). The screw trap sampling at Grayson (RM 5) was later than the primary fry period, so no fry information is available for that site.

Exhibits 3 and 4 have information on the size and numbers of salmon captured in sampling efforts from lower stations, the SJR, and the South Delta. Those include screw trap, trawl, and export salvage sampling programs within the Jan-Jun season that spans the entire juvenile salmon (fry to smolt) rearing and migration period. There were only two salmon captured by seine in the SJR by the USFWS and none at the two SJR sites sampled by the Districts' so no graph for SJR seine catch was included. Fry density was also very low in the Mossdale trawl catch and in the export salvage.

5.5 - Juvenile Salmon Distribution and Temperature Relationships

The seine report classifies juvenile salmon as >50 mm, whereas the screw trap report distinguishes parr (50-69 mm) and smolt (>70 mm) size ranges.

Seine sampling monitored the winter/spring distribution of juvenile salmon (>50 mm) and other fishes in the Tuolumne River (Report 2007-3). The only large catch of juveniles was on 28Feb at Waterford (Hickman Bridge RM 31.6).

Screw trap sampling at Waterford had an estimate of about 37,000 salmon \geq 50 mm (about 7,500 parr and 29,500 smolts) moving past that site. The Grayson trap estimate was only about 950 smolts and the peak passage was associated with a pulse flow in late April (Report 2007-4).

The thermograph data for the Tuolumne and San Joaquin Rivers, along with other monitoring data, are posted at http://tuolumnerivertac.com/data.htm. Figures for WY 2007 daily average thermograph data are in Report 2007-6 and for the first part of WY 2008 in Attachment A.

<u>5.6 – Salmon Smolt Survival</u>

TRTAC smolt survival studies using CWT salmon ended in 2002 and ocean catch and adult returns from that year are complete. CDFG conducted an additional CWT survival evaluation in Apr2005 at about 4,000 cfs. Ocean and inland adult recoveries for that 2004 brood year will be mainly complete in 2008. The updated recovery data for Stanislaus, Tuolumne, and Merced River CWT releases are in Report 2007-5.

5.7 – Project-related Monitoring

No work was conducted in 2007.

5.8 - Other Monitoring Information

It is notable that the 2007 seine sampling in the SJR recorded only five fish species. That is by far the lowest species diversity recorded for the SJR from that sampling program, which had recorded from 12-21 species annually in the 1996-2006 period (Report 2007-3).

Late June and mid-September snorkel surveys were conducted due to favorable (non-flood) flows in 2007. The early survey recorded 67 juvenile Chinook salmon down to RM 47.9, while 343 rainbow trout were observed as far down as RM 35.3. The later survey recorded no salmon and 198 rainbow trout were observed down to RM 38.1, the 2nd highest number of trout for September snorkel surveys in the 2001-2007 period. Report 2007-7 is an updated data summary of the records for rainbow trout.

Aquatic invertebrate sampling was done in the summer of 2007 due to suitable flow conditions. Analysis is proceeding on those samples and an assessment with the 2005 samples may be completed by 2009.

6 - Non-Flow Measure Activities In 2007

The construction of the TRTAC Gasburg Creek sedimentation basin project was completed in 2007. However, revegetation and storm water monitoring was not implemented as was described by the TID Project Manager in the Dec2007 TRTAC meeting restoration update in Attachment B. That was the result of CDFG removing that proposed contract amendment from the agenda of the Nov2007 CALFED amendment meeting.

The TRTAC La Grange gravel addition project (Gravel Infusion Project) was not implemented as was described by the TID Project Manager in the Jun2007 and Sep2007 TRTAC meeting restoration updates in Attachment B. That was the result of CDFG removing the project amendment from the agenda of the May2007 CALFED amendment meeting. CDFG had indicated they were waiting to complete a restoration project review on the Tuolumne and Merced Rivers by the end of 2007, but no report was provided by CDFG as of Mar2008.

The original funding for the Ruddy Project implementation was withdrawn by the funding agencies in 2006 due to problems of the federal land appraisal process. A project redesign and request for the approved funding was submitted by TID in May2007 to CDFG that incorporated both Mining Reach Phases II-III and would use funding originally allotted for Phase III - that request was not acted on by CDFG in 2007.

7 - Anticipated Non-Flow Measure Activities In 2008

Of the ten identified TRTAC priority projects, four of them (SRP 9, 7-11 Mining Reach, RM 43, Gasburg Creek) have been completed. Substantial grant funding was previously approved to

implement three others that can be considered active: Ruddy and Warner-Deardorff projects (Gravel Mining Reach Phases II-III) and the Gravel Infusion Project. However, these TRTAC projects with grants being administered by CDFG will not be implemented in 2008 and their status is uncertain.

The remaining three projects are not active: SRP 10 (no funding for construction, although the design work was completed), gravel cleaning, and the Reed Project (Gravel Mining Reach Phase IV).

8 - Other FERC Settlement Agreement Activities

8.1 - Section 11 - Flood Management

No flood management releases pursuant to ACOE criteria were required in 2007 due to low reservoir storage and the dry conditions (see flow graphs and Don Pedro Reservoir storage graph in Attachment A).

8.2 - Section 19 – Riparian Habitat and Recreation

The East Stanislaus Resource Conservation District (ESRCD) was the public agency funded with the \$500,000 from CCSF pursuant to FSA Section 19. The ESRCD receives assistance from the Natural Resources Conservation Service (NRCS). The amount has been entirely allocated.

9 - Program Expenses Through 2007

Overall funding obligations of FSA costs shared by the Districts and City and County of San Francisco (CCSF) were up to \$1,000,000 for non-flow options (Section 12) and \$1,355,000 for monitoring (Section 13). About \$19,000 was unexpended under Section 12. The Section 13 allocation was reached in 2004, but the Districts and CCSF have continued providing monitoring activities, with the exception of CDFG conducting the fall spawning surveys.

CALFED notified the Districts in Sep2005 that their application for a competitive 3-year monitoring grant was approved for funding. That application was made on behalf of the TRTAC, which had developed and approved the specific river-wide and project monitoring proposal. However, CDFG as grant administrator requested repeated changes to the scope of work. After several iterations of the scope of work were developed and submitted by the Districts at considerable additional expense of time and money, the CDFG had not approved any of them as of March 2007. At that time, CDFG stated they would need to wait until Jul2007 before proceeding further, but the Districts have heard nothing formally from CDFG since about the TRTAC grant. Consequently the TRTAC monitoring grant proposal has not been funded for over two years since approval and the Districts and CCSF have continued to conduct and fund several monitoring activities that were part of the TRTAC grant proposal.

10 - References

Baxter, R. et al. 2008. Pelagic Organism Decline Progress Report: 2007 Synthesis of Results. Interagency Ecological Program for the San Francisco Estuary (IEP). Available at: http://www.science.calwater.ca.gov/pdf/workshops/POD/IEP_POD_2007_synthesis_report_031 http://www.science.calwater.ca.gov/pdf/workshops/POD/IEP_POD_2007_synthesis_report_031

Pacific Fishery Management Council. 2008. Review of 2007 Ocean Salmon Fisheries and Preseason Report 1: stock abundance analysis for 2008 ocean salmon fisheries. Portland, OR. Available at: http://www.pcouncil.org/salmon/salsafe07/salsafe07.html and http://www.pcouncil.org/salmon/salpreI08/salpreI08.html

Peterson, William T., et al. 2006. Ocean conditions and salmon survival in the Northern California Current. Fish Ecology Division, Northwest Fisheries Science Center, National Marine Fisheries Service, Newport OR, 44 pg.

http://www.nwfsc.noaa.gov/research/divisions/fed/ecosysrep.pdf

San Joaquin River Group Authority (SJRGA). 2008. 2007 Annual Technical Report: On implementation and monitoring of the San Joaquin River Agreement and the Vernalis Adaptive Management Plan. Prepared for California State Water Resources Control Board in Compliance with D-1641. Available at http://www.sjrg.org/

Williams, John G. 2006. Central Valley Salmon: A Perspective on Chinook and Steelhead in the Central Valley of California. San Francisco Estuary and Watershed Science. Vol. 4, Issue 3 (December 2006), Article 2. http://repositories.cdlib.org/jmie/sfews/vol4/iss3/art2

11 - List of 1992-2007 Technical Reports by Topic

Salmon Population Models

1992 Appdx. 1: Population Model Documentation 1992 Appdx. 26: Export Mortality Fraction Submodel

1992 Appdx. 2: Stock Recruitment Analysis of the Population Dynamics of San Joaquin River System

Chinook salmon

Report 1996-5: Stock-Recruitment Analysis Report

Salmon Spawning Surveys

Samon Spawm	ng Sui veys
1992 Appdx. 3:	Tuolumne River Salmon Spawning Surveys 1971-88
Report 1996-1:	Spawning Survey Summary Report
96-1.1	1986 Spawning Survey Report
96-1.2	1987 Spawning Survey Report
96-1.3	1988 Spawning Survey Report
96-1.4	1989 Spawning Survey Report
96-1.5	1990 Spawning Survey Report
96-1.6	1991 Spawning Survey Report
96-1.7	1992 Spawning Survey Report
96-1.8	1993 Spawning Survey Report
96-1.9	1994 Spawning Survey Report
96-1.10	1995 Spawning Survey Report
96-1.11	1996 Spawning Survey Report
96-1.12	Population Estimation Methods
1997-1:	1997 Spawning Survey Report and Summary Update
1998-1:	Spawning Survey Summary Update
1999-1:	1998 Spawning Survey Report
2000-1:	1999 and 2000 Spawning Survey Reports
2000-2:	Spawning Survey Summary Update
2001-1:	2001 Spawning Survey Report
2001-2:	Spawning Survey Summary Update
2002-1:	2002 Spawning Survey Report
2002-2:	Spawning Survey Summary Update
2003-1:	Spawning Survey Summary Update
2004-1:	2003 and 2004 Spawning Survey Reports
2004-2:	Spawning Survey Summary Update
2006-1:	2005 and 2006 Spawning Survey Reports
2006-2:	Spawning Survey Summary Update
2007-1:	2007 Spawning Survey Report
2007-2:	Spawning Survey Summary Update

Seine, Snorkel, Fyke Reports and Various Juvenile Salmon Studies

- 1992 Appdx. 10: 1987 Juvenile Chinook salmon Mark-Recapture Study
- 1992 Appdx. 12: Data Reports: Seining of Juvenile Chinook salmon in the Tuolumne, San Joaquin, and Stanislaus Rivers, 1986-89
- 1992 Appdx. 13: Report on Sampling of Chinook Salmon Fry and Smolts by Fyke Net and Seine in the Lower Tuolumne River, 1973-86
- 1992 Appdx. 20: Juvenile Salmon Pilot Temperature Observation Experiments

Report 1996-2:	Juvenile Salmon Summary Report
96-2.1	1986 Snorkel Survey Report
96-2.2	1988-89 Pulse Flow Reports
96-2.3	1990 Juvenile Salmon Report
96-2.4	1991 Juvenile Salmon Report
96-2.5	1992 Juvenile Salmon Report
96-2.6	1993 Juvenile Salmon Report
96-2.7	1994 Juvenile Salmon Report
96-2.8	1995 Juvenile Salmon Report
96-2.9	1996 Juvenile Salmon Report

, o - .,	133000,00000000000000000000000000000000
1997-2:	1997 Juvenile Salmon Report and Summary Update
1998-2:	1998 Juvenile Salmon Report and Summary Update
1999-4:	1999 Juvenile Salmon Report and Summary Update
2000-3:	2000 Seine/Snorkel Report and Summary Update
2001-3:	2001 Seine/Snorkel Report and Summary Update
2002-3:	2002 Seine/Snorkel Report and Summary Update
2003-2:	2003 Seine/Snorkel Report and Summary Update
2004-3:	2004 Seine/Snorkel Report and Summary Update
2005-3:	2005 Seine/Snorkel Report and Summary Update
2006-3:	2006 Seine/Snorkel Report and Summary Update
2007-3:	2007 Seine/Snorkel Report and Summary Update

Screw Trap Monitoring

1996-12:	Screw Trap Monitoring Report: 1995-96
1997-3:	1997 Screw Trap and Smolt Monitoring Report
1998-3:	1998 Tuolumne River Outmigrant Trapping Report
1999-5:	1999 Tuolumne River Upper Rotary Screw Trap Report
2000-4:	2000 Tuolumne River Smolt Survival and Upper Screw Traps Report
2000-5:	1999-2000 Grayson Screw Trap Report
2001-4:	2001 Grayson Screw Trap Report
2004-4:	1998, 2002, and 2003 Grayson Screw Trap Reports
2004-5:	2004 Grayson Screw Trap Report
2005-4:	2005 Grayson Screw Trap Report
2005-5:	Rotary Screw Trap Summary Update
2006-4:	2006 Rotary Screw Trap Report
2006-5:	Rotary Screw Trap Summary Update

2007-4: 2007 Rotary Screw Trap Report

Fluctuation Assessments

1992 Appdx. 14: Fluctuation Flow Study Report 1992 Appdx. 15: Fluctuation Flow Study Plan: Draft

Report 2000-6: Tuolumne River Chinook Salmon Fry and Juvenile Stranding Report

2005 Ten-Year Summary Report Appdx. E: Stranding Survey Data (1996-2002)

Predation Evaluations

1992 Appdx. 22: Lower Tuolumne River Predation Study Report 1992 Appdx. 23: Effects of Turbidity on Bass Predation Efficiency

2006-9: Lower Tuolumne River Predation Assessment Final Report

Smolt Monitoring and Survival Evaluations

1992 Appdx. 21: Possible Effects of High Water Temperature on Migrating Salmon Smolts in the San

Joaquin River

1996-13: Coded-wire Tag Summary Report1998-4: 1998 Smolt Survival Peer Review Report

1998-5: CWT Summary Update

1999-7: Coded-wire Tag Summary Update

2000-4: 2000 Tuolumne River Smolt Survival and Upper Screw Traps Report

2000-8: Coded-wire Tag Summary Update
2001-5: Large CWT Smolt Survival Analysis
2001-6: Coded-wire Tag Summary Update
2002-4: Large CWT Smolt Survival Analysis
2002-5: Coded-wire Tag Summary Update
2003-3: Coded-wire Tag Summary Update

2004-7: Large CWT Smolt Survival Analysis Update

2004-8: Coded-wire Tag Summary Update 2005-6: Coded-wire Tag Summary Update 2006-6: Coded-wire Tag Summary Update 2007-5: Coded-wire Tag Summary Update

Fish Community Assessments

1992 Appdx. 24: Effects of Introduced Species of Fish in the San Joaquin River System

1992 Appdx. 27: Summer Flow Study Report 1988-90

Report 1996-3: Summer Flow Fish Study Annual Reports: 1991-94

96-3.1 1991 Report96-3.2 1992 Report96-3.3 1993 Report96-3.4 1994 Report

2001-8: Distribution and Abundance of Fishes Publication

2002-9: Publication on the Effects of Flow on Fish Communities

2007-7: 2007 Rainbow Trout Data Summary Report

Invertebrate Reports

1992 Appdx. 16: Aquatic Invertebrate Studies Report

1992 Appdx. 28: Summer Flow Invertebrate Study

Report 1996-4: Summer Flow Aquatic Invertebrate Annual Reports: 1989-93

96-4.1 1989 Report 96-4.2 1990 Report

96-4.3 1991 Report

96-4.4 1992 Report

96-4.5 1993 Report

1996-9: Aquatic Invertebrate Report 2002-8: Aquatic Invertebrate Report

2004-9: Aquatic Invertebrate Monitoring Report (2003-2004)

Delta Salmon Salvage

1999-6: 1993-99 Delta Salmon Salvage Report

Gravel, Incubation, and Redd Distribution Studies

1992 Appdx. 6: Spawning Gravel Availability and Superimposition Report (incl. map)

1992 Appdx. 7: Salmon Redd Excavation Report

1992 Appdx. 8: Spawning Gravel Studies Report

1992 Appdx. 9: Spawning Gravel Cleaning Methodologies

1992 Appdx. 11: An Evaluation of the Effect of Gravel Ripping on Redd Distribution

1996-6: Redd Superimposition Report 1996-7: Redd Excavation Report

1996-8: Gravel Studies Report: 1987-89

1996-10: Gravel Cleaning Report: 1991-93

2000-7: Tuolumne River Substrate Permeability Assessment and Monitoring Program Report

2006-7: Survival to Emergence Study Report

Water Temperature and Water Quality

1992 Appdx. 17: Preliminary Tuolumne River Water Temperature Report

1992 Appdx. 18: Instream Temperature Model Documentation: Description and Calibration

1992 Appdx. 19: Modeled Effects of La Grange Releases on Instream Temperatures in the Lower

Tuolumne River

1996-11: Intragravel Temperature Report: 1991

1997-5: 1987-97 Water Temperature Monitoring Data Report 2002-7: 1998-2002 Temperature and Conductivity Data Report

2004-10: 2004 Water Quality Report

2007-6: Flow, Delta Export, Weather, and Water Quality Data Report: 2003-2007

IFIM Assessment

1992 Appdx. 4: Instream Flow Data Processing, Tuolumne River

1992 Appdx. 5: Analysis of 1981 Lower Tuolumne River IFIM Data

1995 USFWS Report on the Relationship between Instream Flow and Physical Habitat Availability – submitted by Districts to FERC in May 2004

Flow and Delta Exports

1997-4: Streamflow and Delta Water Export Data Report

2002-6: 1998-2002 Streamflow and Delta Water Export Data Report

2003-4: Review of 2003 Summer Flow Operation

2007-6: Flow, Delta Export, Weather, and Water Quality Data Report: 2003-2007

Restoration, Project Monitoring, and Mapping

1996-14: Tuolumne River GIS Database Report and Map

1999-8: A Summary of the Habitat Restoration Plan for the Lower Tuolumne River Corridor

1999-9: Habitat Restoration Plan for the Lower Tuolumne River Corridor

1999-10: 1998 Restoration Project Monitoring Report1999-11: 1999 Restoration Project Monitoring Report

2001-7: Adaptive Management Forum Report 2004-12: Coarse Sediment Management Plan

2004-13: Tuolumne River Floodway Restoration (Design Manual)

2005 Ten-Year Summary Report Appdx. D: Salmonid Habitat Maps 2005 Ten-Year Summary Report Appdx. F: GIS Mapping Products

2005-7: Bobcat Flat/River Mile 43: Phase 1 Project Completion Report

2006-8: Special Run Pool 9 and 7/11 Reach: Post-Project Monitoring Synthesis Report

2006-10: Tuolumne River La Grange Gravel Addition, Phase II Annual Report

2006-11: Tuolumne River La Grange Gravel Addition, Phase II Geomorphic Monitoring Report

General Monitoring Information

1992 Fisheries Studies Report

2002-10: 2001-2002 Annual CDFG Sportfish Restoration Report

2005 Ten-Year Summary Report

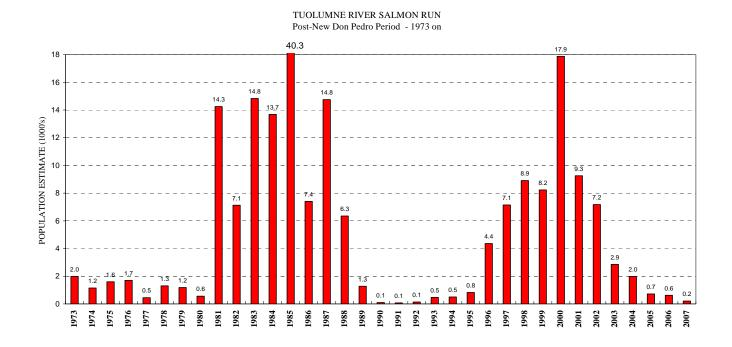


Exhibits

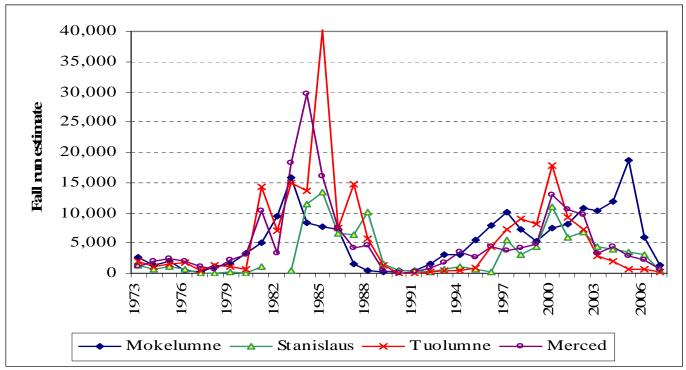
- 1. Spawning run estimates
- 2. Ocean catch and harvest rate data
- 3. 2007 Basin flow and salmon rearing/outmigration data
- 4. Delta export and salmon salvage data



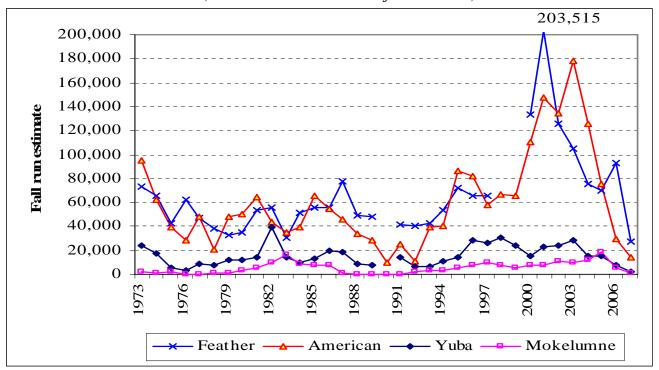
Exhibit 1 – Spawning run estimates



San Joaquin River Tributaries Fall-run Salmon Estimates - Hatcheries are on Merced and Mokelumne (Mokelumne is an Eastside Delta tributary)



Other Fall-run Salmon Rivers in Central Valley (all but Yuba River have major hatcheries)



Combined Natural Spawning and Hatchery Total Since 1986

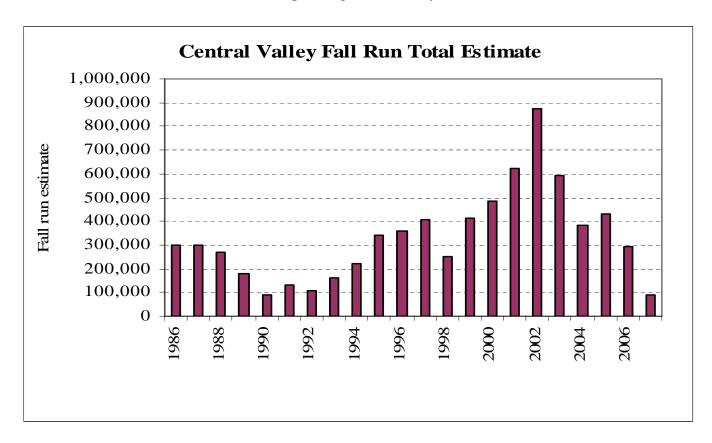
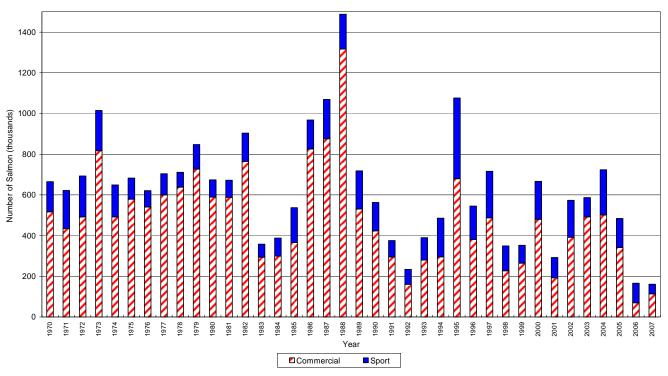
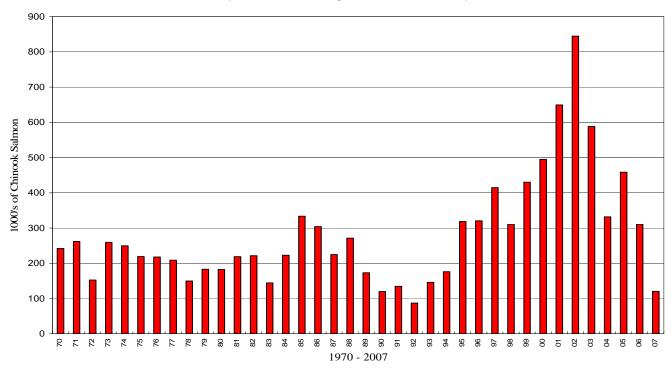


Exhibit 2 - Ocean catch and harvest rate data

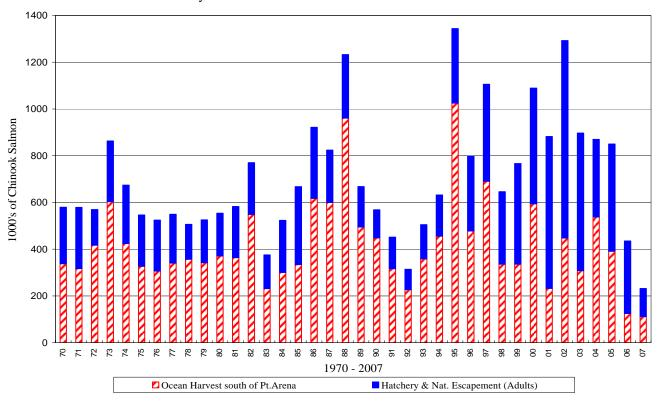
California Chinook Landings: Commercial Troll Harvest and Sport Catch



Hatchery and Natural Escapement: Central Valley Adults



Central Valley Chinook Salmon Abundance Index: River and Ocean Totals



Central Valley Ocean Harvest Rate Index (south of Pt. Arena)

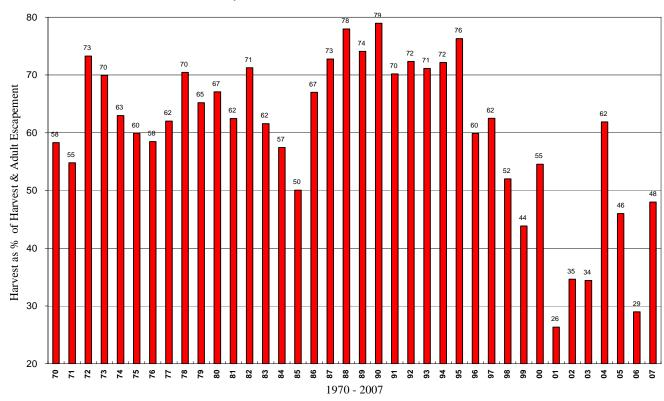
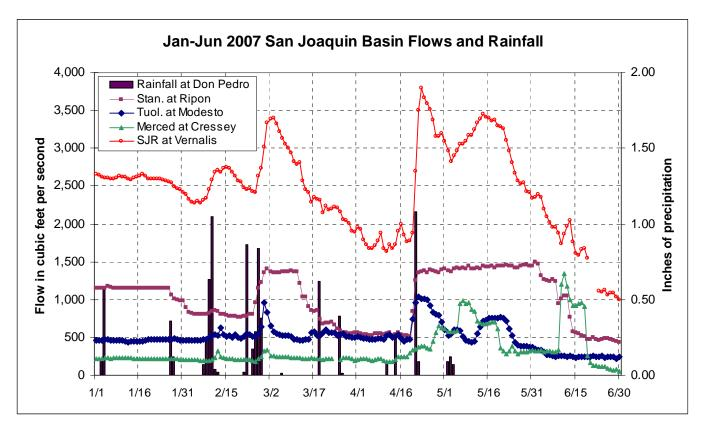
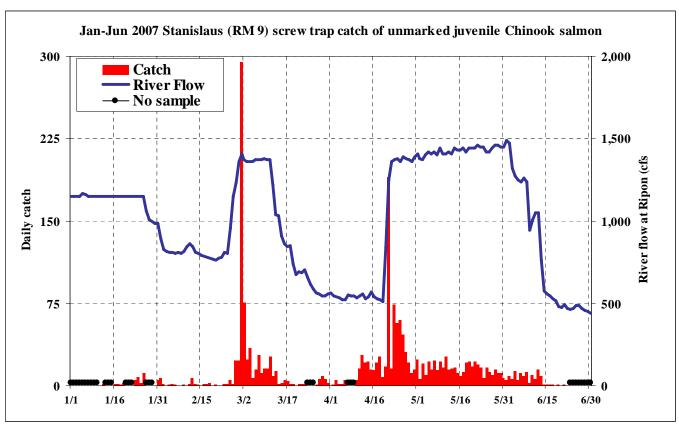
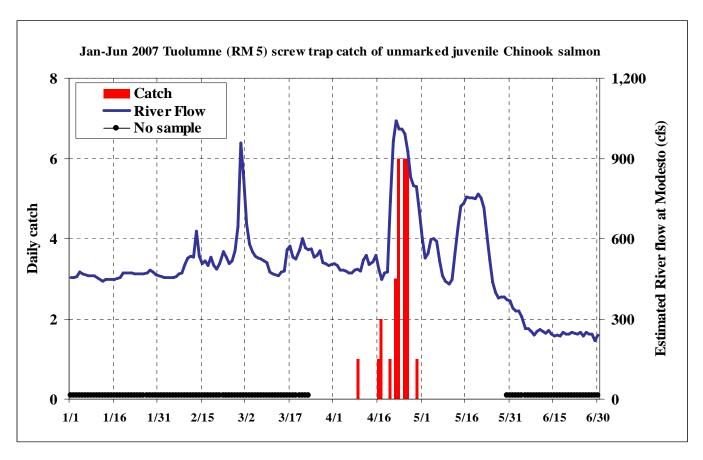
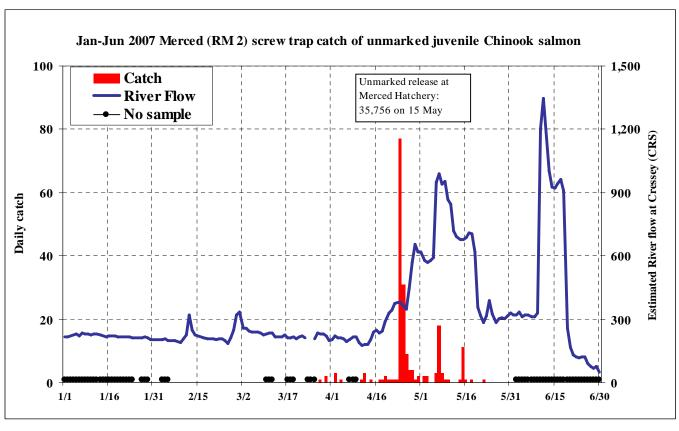


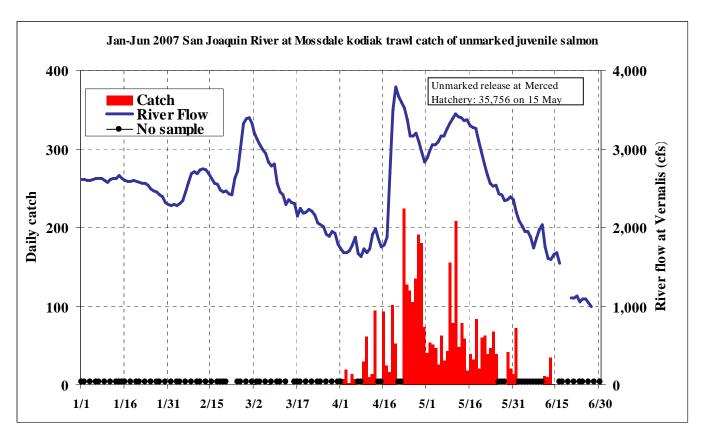
Exhibit 3 – Basin flow and salmon rearing/outmigration data

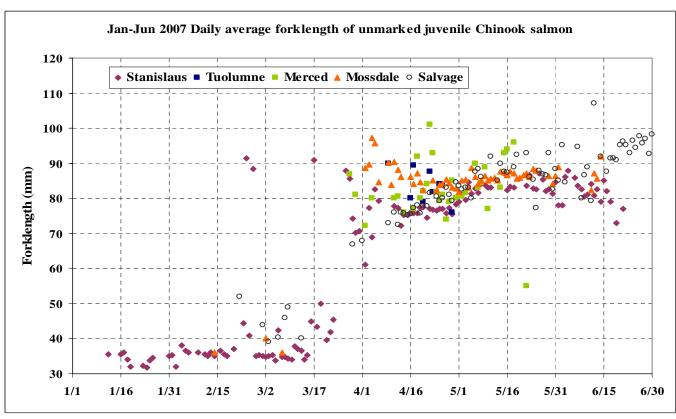




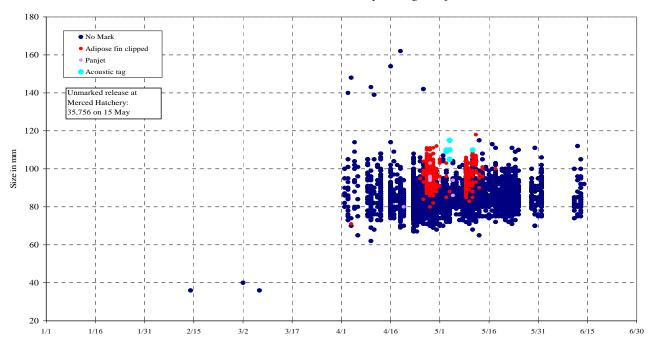




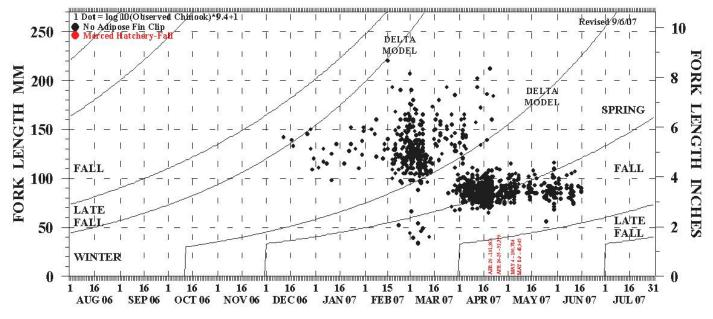




Jan-Jun 2007 Mossdale Kodiak trawl individual daily forklengths of juvenile Chinook salmon



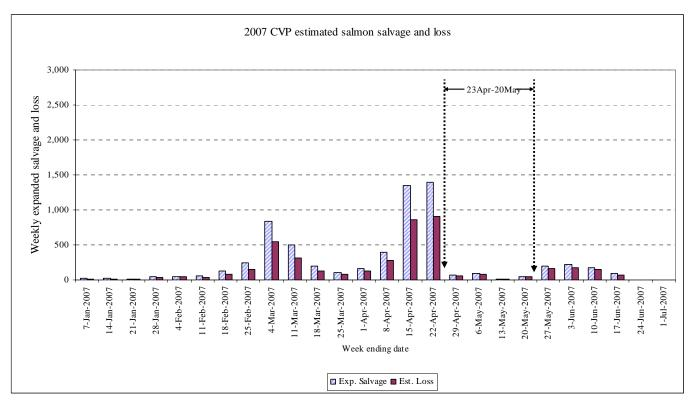
OBSERVED CHINOOK SALVAGE AT THE SWP & CVP DELTA FISH FACILITIES 8/1/06 THROUGH 7/31/07

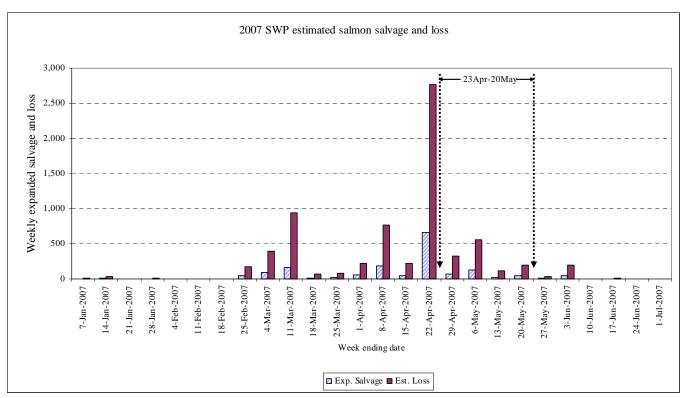


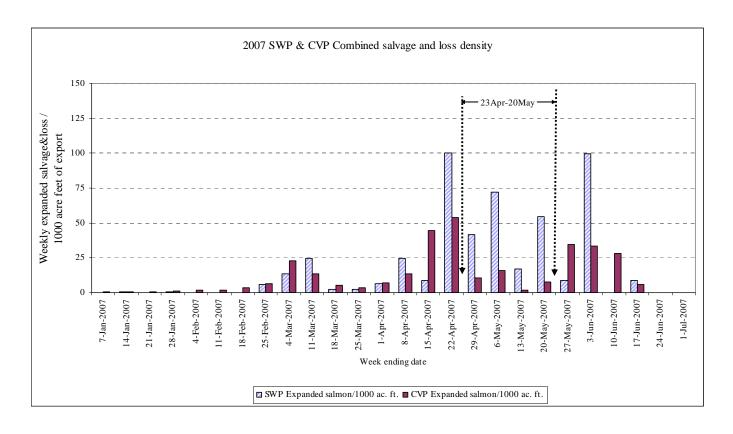
Note: "Delta Model" size/date categories are not necessarily representative of San Joaquin salmon

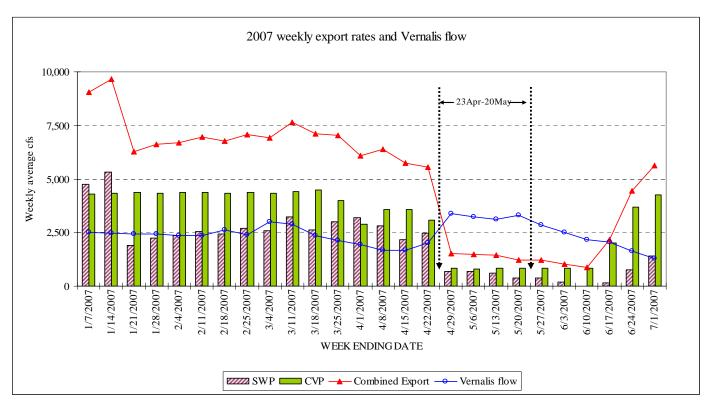
Exhibit 4 – Delta export and salmon salvage data Weekly salvage and export data for Jan-Jun 2006

	CATTION DE	riod is shaded	-)						
STATE WATE	R PROJE	CT					SWP	SWP	CVP&SWF
week ending	IN I INOUE						Expanded	Combined	average
date	Total chine	ook salvage		Combined	Ave. cfs	Acre ft.	salvage/	salvage & loss	
4400		Exp.Salvage	Est. Loss	salvage & loss	Export	Export	1000 ac.ft.	per 1000 ac.ft.	(cfs)
7-Jan-2007	1	2	9	11	4,739	65,782	0.0	0.2	9,045
14-Jan-2007	2	9	39	48	5,323	73,895	0.1	0.6	9,671
21-Jan-2007	0	0	0	0	1,901	26,386	0.0	0.0	6,272
28-Jan-2007	1	4	17	21	2,257	31,331	0.1	0.7	6,602
4-Feb-2007	0	0	0	0	2,340	32,476	0.0	0.0	6,695
11-Feb-2007	0	0	0	0	2,559	35,518	0.0	0.0	6,946
18-Feb-2007	0	0	0	0	2,433	33,776	0.0	0.0	6,768
25-Feb-2007	19	41	175	216	2,710	37,619	1.1	5.7	7,081
4-Mar-2007	35	91	398	489	2,597	36,053	2.5	13.6	6,917
11-Mar-2007	58	158	939	1,097	3,219	44,685	3.5	24.5	7,638
18-Mar-2007	4	16	70	86	2,631	36,525	0.4	2.4	7,121
25-Mar-2007	6	18	78	96	3,009	41,774	0.4	2.3	7,016
1-Apr-2007	15	53	225	278	3,179	44,126	1.2	6.3	6,072
8-Apr-2007	59	182	772	954	2,801	38,881	4.7	24.5	6,383
15-Apr-2007	22	51	216	267	2,177	30,215	1.7	8.8	5,750
22-Apr-2007	211	661	2762	3,423	2,461	34,155	19.4	100.2	5,541
29-Apr-2007	29	75	323	398	690	9,584	7.8	41.5	1,529
6-May-2007	41	130	562	692	690	9,580	13.6	72.2	1,498
13-May-2007	9	28	119	147	614	8,517	3.3	17.3	1,464
20-May-2007	17	44	199	243	374	4,455	9.9	54.5	1,226
27-May-2007	3	7	33	40	382	4,550	1.5	8.8	1,233
3-Jun-2007	22	42	197	239	173	2,403	17.5	99.4	1,027
10-Jun-2007	0	0	0	0	13	178	0.0	0.0	862
17-Jun-2007	1	3	15.45	18	149	2,074	1.4	8.9	2,161
24-Jun-2007	0	0	0	0	765	10,619	0.0	0.0	4,456
1-Jul-2007	0	0	0	0	1,394	19,350	0.0	0.0	5,638
Tot&avg VAMP	555 96	1,615 277	7,148 1,203	8,763 1,480	1,984 592	714,507 32,136	3.5 9	18.9 46	5,100 1,429
	96 LLEY PRO	277	-						1,429 Vernalis
VAMP CENTRAL VA	96 LLEY PRO Total chine	277 DJECT	-	1,480	592	32,136	9 CVP Expanded	46 CVP Combined	1,429 Vernalis
VAMP CENTRAL VA week ending	96 LLEY PRO Total chine	277 OJECT Ook salvage	1,203	1,480 Combined	592 Ave. cfs	32,136 Acre ft.	9 CVP Expanded salvage/	46 CVP Combined salvage & loss	1,429 Vernalis
VAMP CENTRAL VA week ending date	96 LLEY PRO Total chino Observed	277 OJECT ook salvage Expanded	1,203 Est. Loss	1,480 Combined salvage & loss	592 Ave. cfs Export	32,136 Acre ft. Export	CVP Expanded salvage/ 1000 ac.ft.	CVP Combined salvage & loss per 1000 ac.ft.	1,429 Vernalis flow (cfs)
VAMP CENTRAL VA week ending date 7-Jan-2007	96 LLEY PRO Total chino Observed 2	277 OJECT ook salvage Expanded 24	1,203 Est. Loss 16	1,480 Combined salvage & loss	Ave. cfs Export 4,306	32,136 Acre ft. Export 59,768	CVP Expanded salvage/ 1000 ac.ft. 0.4	CVP Combined salvage & loss per 1000 ac.ft. 0.7	Vernalis flow (cfs) 2,506
VAMP CENTRAL VA week ending date 7-Jan-2007 14-Jan-2007	96 LLEY PRO Total chino Observed 2 2	277 OJECT ook salvage Expanded 24 24	1,203 Est. Loss 16 16	1,480 Combined salvage & loss 40 40	592 Ave. cfs Export 4,306 4,347	32,136 Acre ft. Export 59,768 60,345	CVP Expanded salvage/ 1000 ac.ft. 0.4 0.4	CVP Combined salvage & loss per 1000 ac.ft. 0.7 0.7	1,429 Vernalis flow (cfs) 2,506 2,456
VAMP CENTRAL VA week ending date 7-Jan-2007 14-Jan-2007 21-Jan-2007	96 LLEY PRO Total chino Observed 2 2 1 4 4	277 OJECT ook salvage Expanded 24 24 12 48 48	1,203 Est. Loss 16 16 8 32 42	1,480 Combined salvage & loss 40 40 20 80 90	592 Ave. cfs Export 4,306 4,347 4,371 4,345 4,356	32,136 Acre ft. Export 59,768 60,345 60,674	9 CVP Expanded salvage/ 1000 ac.ft. 0.4 0.2 0.8	20 CVP Combined salvage & loss per 1000 ac.ft. 0.7 0.7 0.3 1.3 1.5	Vernalis flow (cfs) 2,506 2,456 2,430
VAMP CENTRAL VA week ending date 7-Jan-2007 14-Jan-2007 21-Jan-2007 28-Jan-2007	96 LLEY PRO Total chim Observed 2 2 1 4 4 5	DJECT ook salvage Expanded 24 12 48 48 60	Est. Loss 16 8 32 42 39	1,480 Combined salvage & loss 40 40 20 80 90 99	592 Ave. cfs Export 4,306 4,347 4,347 4,345 4,356 4,387	32,136 Acre ft. Export 59,768 60,674 60,311 60,460 60,896	9 CVP Expanded salvage/ 1000 ac.ft. 0.4 0.4 0.2 0.8 0.8	200 CVP Combined salvage & loss per 1000 ac.ft. 0.7 0.3 1.3 1.5 1.6	Vernalis flow (cfs) 2,506 2,456 2,430 2,444
VAMP CENTRAL VA week ending date 7-Jan-2007 21-Jan-2007 28-Jan-2007 4-Feb-2007 11-Feb-2007 18-Feb-2007	96 LLEY PRO Total chim Observed 2 1 4 4 5 11	277 OJECT Ook salvage Expanded 24 12 48 48 60 132	1,203 Est. Loss 16 16 8 32 42 39 85	1,480 Combined salvage & loss 40 20 80 90 99	592 Ave. cfs Export 4,306 4,347 4,371 4,345 4,356 4,387 4,334	32,136 Acre ft. Export 59,768 60,345 60,674 60,311 60,460 60,896 60,164	9 CVP Expanded salvage/ 1000 ac.ft. 0.4 0.2 0.8 0.8 1.0 2.2	CVP Combined salvage & loss per 1000 ac.ft. 0.7 0.3 1.3 1.5 1.6 3.6	1,429 Vernalis flow (cfs) 2,506 2,456 2,430 2,444 2,365 2,356 2,621
CENTRAL VA week ending date 7-Jan-2007 14-Jan-2007 28-Jan-2007 4-Feb-2007 11-Feb-2007 18-Feb-2007 25-Feb-2007	96 LLEY PRO Total chim Observed 2 1 4 4 5 11 20	277 OJECT Ook salvage Expanded 24 12 48 48 60 132 240	1,203 Est. Loss 16 16 8 32 42 39 85 155	1,480 Combined salvage & loss 40 40 20 80 90 99 217 395	592 Ave. cfs Export 4,306 4,347 4,371 4,345 4,356 4,387 4,334 4,371	32,136 Acre ft. Export 59,768 60,345 60,674 60,311 60,460 60,896 60,164 60,672	9 CVP Expanded salvage/ 1000 ac.ft. 0.4 0.4 0.2 0.8 0.8 1.0 2.2 4.0	CVP Combined salvage & loss per 1000 ac.ft. 0.7 0.7 0.3 1.3 1.5 1.6 3.6 6.5	1,429 Vernalis flow (cfs) 2,506 2,456 2,430 2,444 2,365 2,356 2,621 2,393
CENTRAL VA week ending date 7-Jan-2007 14-Jan-2007 21-Jan-2007 28-Jan-2007 4-Feb-2007 11-Feb-2007 18-Feb-2007 4-Mar-2007	96 LLEY PRO Total chim Observed 2 1 4 4 5 11 20 70	277 OJECT ook salvage Expanded 24 12 48 48 60 132 240 840	1,203 Est. Loss 16 16 8 32 42 39 85 155 545	1,480 Combined salvage & loss 40 40 20 80 90 99 217 395 1,385	592 Ave. cfs Export 4,306 4,347 4,371 4,345 4,387 4,334 4,371 4,320	32,136 Acre ft. Export 59,768 60,345 60,674 60,311 60,460 60,396 60,164 60,672 59,966	9 CVP Expanded salvage/ 1000 ac.ft. 0.4 0.4 0.2 0.8 0.8 1.0 2.2 4.0 14.0	CVP Combined salvage & loss per 1000 ac.ft. 0.7 0.7 0.3 1.3 1.5 1.6 3.6 6.5 23.1	1,429 Vernalis flow (cfs) 2,506 2,456 2,430 2,444 2,365 2,356 2,621 2,393 3,002
CENTRAL VA week ending date 7-Jan-2007 14-Jan-2007 21-Jan-2007 4-Feb-2007 11-Feb-2007 18-Feb-2007 25-Feb-2007 4-Mar-2007 11-Mar-2007	96 **LLEY PRO Total chim Observed 2 1 4 4 5 11 20 70 42	277 OJECT ook salvage Expanded 24 12 48 48 60 132 240 840 504	1,203 Est. Loss 16 16 8 32 42 39 85 155 545 316	1,480 Combined salvage & loss 40 40 20 80 90 99 217 395 1,385 820	592 Ave. cfs Export 4,306 4,347 4,371 4,345 4,387 4,334 4,371 4,320 4,419	32,136 Acre ft. Export 59,768 60,345 60,674 60,311 60,460 60,396 60,164 60,672 59,966 61,342	9 CVP Expanded salvage/ 1000 ac.ft. 0.4 0.4 0.2 0.8 1.0 2.2 4.0 14.0 8.2	200 CVP Combined salvage & loss per 1000 ac.ft. 0.7 0.7 0.3 1.3 1.5 1.6 3.6 6.5 23.1 13.4	1,429 Vernalis flow (cfs) 2,506 2,456 2,430 2,444 2,365 2,356 2,621 2,393 3,002 2,876
VAMP CENTRAL VA week ending date 7-Jan-2007 14-Jan-2007 21-Jan-2007 4-Feb-2007 11-Feb-2007 18-Feb-2007 4-Mar-2007 11-Mar-2007 18-Mar-2007	96 LLEY PRO Total chim Observed 2 2 1 4 4 5 11 20 70 42 16	277 OJECT ook salvage Expanded 24 24 12 48 60 132 240 840 504	1,203 Est. Loss 16 16 8 32 42 39 85 155 545 316 125	1,480 Combined salvage & loss 40 40 20 80 90 99 217 395 1,385 820 317	592 Ave. cfs Export 4,306 4,347 4,371 4,345 4,356 4,387 4,334 4,371 4,320 4,419 4,490	32,136 Acre ft. Export 59,768 60,345 60,674 60,311 60,460 60,896 60,164 60,672 59,966 61,342 62,326	9 CVP Expanded salvage/ 1000 ac.ft. 0.4 0.2 0.8 0.8 1.0 2.2 4.0 14.0 8.2 3.1	46 CVP Combined salvage & loss per 1000 ac.ft. 0.7 0.7 0.3 1.3 1.5 1.6 3.6 6.5 23.1 13.4 5.1	1,429 Vernalis flow (cfs) 2,506 2,456 2,430 2,444 2,365 2,356 2,621 2,393 3,002 2,876 2,345
CENTRAL VA week ending date 7-Jan-2007 14-Jan-2007 21-Jan-2007 4-Feb-2007 11-Feb-2007 18-Feb-2007 4-Mar-2007 11-Mar-2007 18-Mar-2007 25-Mar-2007	96 LLEY PRO Total chim Observed 2 2 1 4 4 5 11 20 70 42 16 10	277 OJECT ook salvage Expanded 24 24 12 48 60 132 240 840 504 192 109	1,203 Est. Loss 16 16 8 32 42 39 85 155 545 316 125 76	1,480 Combined salvage & loss 40 40 20 80 90 99 217 395 1,385 820 317	592 Ave. cfs Export 4,306 4,347 4,371 4,345 4,356 4,387 4,334 4,371 4,320 4,419 4,490 4,007	32,136 Acre ft. Export 59,768 60,345 60,674 60,311 60,460 60,896 60,164 60,672 59,966 61,342 62,326 55,619	9 CVP Expanded salvage/ 1000 ac.ft. 0.4 0.2 0.8 0.8 1.0 2.2 4.0 14.0 8.2 3.1 2.0	CVP Combined salvage & loss per 1000 ac.ft. 0.7 0.7 0.3 1.3 1.5 1.6 3.6 6.5 23.1 13.4 5.1 3.3	1,429 Vernalis flow (cfs) 2,506 2,456 2,430 2,444 2,365 2,356 2,621 2,393 3,002 2,876 2,345 2,112
CENTRAL VA week ending date 7-Jan-2007 21-Jan-2007 28-Jan-2007 4-Feb-2007 11-Feb-2007 25-Feb-2007 4-Mar-2007 18-Mar-2007 25-Mar-2007	96 LLEY PRO Total chino Observed 2 2 1 4 4 5 11 20 70 42 16 10 14	277 OJECT ook salvage Expanded 24 24 12 48 48 60 132 240 840 504 192 109 168	1,203 Est. Loss 16 16 16 8 32 42 39 85 155 545 316 125 76 125	1,480 Combined salvage & loss 40 20 80 90 99 217 395 1,385 820 317 185 293	592 Ave. cfs Export 4,306 4,347 4,371 4,345 4,356 4,387 4,334 4,371 4,320 4,419 4,490 4,007 2,894	32,136 Acre ft. Export 59,768 60,345 60,674 60,311 60,460 60,96 60,164 60,672 59,966 61,342 62,326 55,619 40,166	9 CVP Expanded salvage/ 1000 ac.ft. 0.4 0.2 0.8 0.8 1.0 2.2 4.0 14.0 8.2 3.1 2.0 4.2	CVP Combined salvage & loss per 1000 ac.ft. 0.7 0.7 0.3 1.3 1.5 1.6 3.6 6.5 23.1 13.4 5.1 3.3 7.3	1,429 Vernalis flow (cfs) 2,506 2,456 2,430 2,444 2,365 2,356 2,621 2,393 3,002 2,876 2,345 2,112 1,923
CENTRAL VA week ending date 7-Jan-2007 21-Jan-2007 28-Jan-2007 4-Feb-2007 11-Feb-2007 25-Feb-2007 4-Mar-2007 18-Mar-2007 18-Mar-2007 25-Mar-2007 4-Apr-2007 8-Apr-2007	96 LLEY PRO Total chino Observed 2 1 4 4 5 11 20 70 42 16 10 14 35	277 OJECT ook salvage Expanded 24 12 48 48 60 132 240 840 504 192 109 168 400	Est. Loss 16 16 8 32 42 39 85 155 545 316 125 76 125 274	1,480 Combined salvage & loss 40 20 80 90 99 217 395 1,385 820 317 185 293 674	Ave. cfs Export 4,306 4,347 4,345 4,356 4,387 4,334 4,371 4,320 4,419 4,490 4,007 2,894 3,582	32,136 Acre ft. Export 59,768 60,345 60,674 60,311 60,460 60,896 60,164 60,672 59,966 61,342 62,326 53,619 40,166 49,716	9 CVP Expanded salvage/ 1000 ac ft. 0.4 0.2 0.8 0.8 1.0 2.2 4.0 14.0 8.2 3.1 2.0 4.2 8.0	CVP Combined salvage & loss per 1000 ac.ft. 0.7 0.3 1.3 1.5 1.6 3.6 6.5 23.1 13.4 5.1 3.3 7.3	1,429 Vernalis flow (cfs) 2,506 2,456 2,430 2,444 2,365 2,356 2,621 2,393 3,002 2,876 2,345 2,112 1,923 1,681
CENTRAL VA week ending date 7-Jan-2007 21-Jan-2007 28-Jan-2007 4-Feb-2007 11-Feb-2007 25-Feb-2007 4-Mar-2007 11-Mar-2007 18-Mar-2007 18-Mar-2007 18-Mar-2007 1-Apr-2007 1-Apr-2007	96 LLEY PRO Total chino Observed 2 1 4 4 5 11 20 70 42 16 10 14 35 112	277 OJECT ook salvage Expanded 24 12 48 48 60 132 240 840 504 192 109 168 400 1344	Est. Loss 16 16 8 32 42 39 85 155 545 316 125 76 125 274 861	1,480 Combined salvage & loss 40 40 20 80 90 99 217 395 1,385 820 317 185 293 674 2,205	592 Ave. cfs Export 4,306 4,347 4,371 4,345 4,356 4,387 4,334 4,371 4,320 4,419 4,400 2,894 3,582 3,573	32,136 Acre ft. Export 59,768 60,345 60,674 60,311 60,460 60,896 60,164 60,672 59,966 61,342 62,326 53,619 40,166 49,716 49,599	9 CVP Expanded salvage/ 1000 ac.ft. 0.4 0.2 0.8 0.8 1.0 2.2 4.0 14.0 8.2 3.1 2.0 4.2 8.0 27.1	CVP Combined salvage & loss per 1000 ac.ft. 0.7 0.3 1.3 1.5 1.6 3.6 6.5 23.1 13.4 5.1 3.3 7.3 13.6 44.5	1,429 Vernalis flow (cfs) 2,506 2,456 2,430 2,444 2,365 2,356 2,621 2,393 3,002 2,876 2,345 2,112 1,923 1,681 1,665
CENTRAL VA week ending date 7-Jan-2007 21-Jan-2007 28-Jan-2007 4-Feb-2007 11-Feb-2007 25-Feb-2007 4-Mar-2007 11-Mar-2007 18-Mar-2007 18-Mar-2007 1-Apr-2007 1-Apr-2007 2-Apr-2007 22-Apr-2007	96 LLEY PRO Total chim Observed 2 1 4 4 5 11 20 70 42 16 10 14 35 112 116	277 DJECT Dok salvage Expanded 24 12 48 48 60 132 240 840 504 192 109 168 400 1344 1392	1,203 Est. Loss 16 8 32 42 39 85 155 545 316 125 76 125 274 861 908	1,480 Combined salvage & loss 40 40 20 80 90 99 217 395 1,385 820 317 1185 293 674 2,205 2,300	Ave. cfs Export 4,306 4,347 4,371 4,345 4,356 4,387 4,334 4,371 4,320 4,419 4,900 2,894 3,582 3,573 3,080	32,136 Acre ft. Export 59,768 60,674 60,311 60,460 60,896 60,164 60,672 59,966 61,342 62,326 55,619 40,166 49,716 49,599 42,759	9 CVP Expanded salvage/ 1000 ac.ft. 0.4 0.2 0.8 1.0 2.2 4.0 14.0 8.2 3.1 2.0 4.2 8.0 27.1	CVP Combined salvage & loss per 1000 ac.ft. 0.7 0.3 1.3 1.5 1.6 3.6 6.5 23.1 13.4 5.1 3.3 7.3 13.6 44.5 53.8	1,429 Vernalis flow (cfs) 2,506 2,430 2,444 2,365 2,356 2,621 2,393 3,002 2,876 2,345 2,112 1,923 1,681 1,665 2,024
CENTRAL VA week ending date 7-Jan-2007 21-Jan-2007 28-Jan-2007 4-Feb-2007 11-Feb-2007 25-Feb-2007 4-Mar-2007 11-Mar-2007 12-Mar-2007 13-Apr-2007 15-Apr-2007 22-Apr-2007 29-Apr-2007	96 LLEY PRO Total chimo Observed 2 1 4 4 5 11 20 70 42 16 10 14 35 112 116 6	277 DJECT Dok salvage Expanded 24 12 48 48 60 132 240 840 504 192 109 168 400 1344 1392 66	1,203 Est. Loss 16 8 32 42 39 85 155 545 316 125 76 125 274 861 908	1,480 Combined salvage & loss 40 20 80 90 99 217 395 1,385 820 317 185 293 674 2,205 2,300 121	592 Ave. cfs Export 4,304 4,347 4,347 4,345 4,356 4,387 4,334 4,371 4,320 4,419 4,490 4,007 2,894 3,582 3,573 3,080 838	32,136 Acre ft. Export 59,768 60,674 60,311 60,460 60,896 60,164 60,672 59,966 61,342 62,326 55,619 40,166 49,716 49,599 42,759 11,636	9 CVP Expanded salvage/ 1000 ac.ft. 0.4 0.2 0.8 1.0 2.2 4.0 14.0 8.2 3.1 2.0 4.2 8.0 27.1 32.6 5.7	CVP Combined salvage & loss per 1000 ac.ft. 0.7 0.3 1.3 1.5 1.6 3.6 6.5 23.1 13.4 5.1 3.3 7.3 13.6 44.5 53.8 10.4	1,429 Vernalis flow (cfs) 2,506 2,456 2,430 2,444 2,365 2,356 2,621 2,393 3,002 2,876 2,345 2,112 1,923 1,681 1,665 2,024 3,382
CENTRAL VA week ending date 7-Jan-2007 21-Jan-2007 28-Jan-2007 4-Feb-2007 11-Feb-2007 25-Feb-2007 4-Mar-2007 11-Mar-2007 12-Mar-2007 1-Apr-2007 8-Apr-2007 15-Apr-2007 29-Apr-2007 6-May-2007	96 LLEY PRO Total chim Observed 2 1 4 4 5 11 20 70 42 16 10 14 35 112 116 6 8	277 DJECT Dok salvage Expanded 24 12 48 48 60 132 240 840 504 192 109 168 400 1344 1392 66 96	1,203 Est. Loss 16 16 8 32 42 39 85 155 545 316 125 76 125 274 861 908 55 83	1,480 Combined salvage & loss 40 40 20 80 90 91 217 395 1,385 820 317 185 293 674 2,205 2,300 121 179	592 Ave. cfs Export 4,306 4,347 4,347 4,345 4,356 4,387 4,334 4,371 4,320 4,419 4,490 4,007 2,894 3,573 3,080 838 808	32,136 Acre ft. Export 59,768 60,674 60,311 60,460 60,896 60,164 60,672 59,966 61,342 62,326 55,619 40,166 49,759 42,759 11,636 11,210	9 CVP Expanded salvage/ 1000 ac.ft. 0.4 0.4 0.2 0.8 1.0 2.2 4.0 14.0 8.2 3.1 2.0 4.2 8.0 27.1 32.6 5.7 8.6	CVP Combined salvage & loss per 1000 ac.ft. 0.7 0.3 1.3 1.5 1.6 3.6 6.5 23.1 13.4 5.1 3.3 7.3 13.6 44.5 53.8 10.4 16.0	1,429 Vernalis flow (cfs) 2,506 2,456 2,430 2,444 2,365 2,356 2,621 2,393 3,002 2,876 2,345 2,112 1,923 1,681 1,665 2,024 3,382 3,216
CENTRAL VA week ending date 7-Jan-2007 21-Jan-2007 28-Jan-2007 4-Feb-2007 11-Feb-2007 25-Feb-2007 4-Mar-2007 11-Mar-2007 12-Mar-2007 1-Apr-2007 1-Apr-2007 25-Apr-2007 29-Apr-2007 29-Apr-2007 1-May-2007	96 LLEY PRO Total chim Observed 2 1 4 4 5 11 20 70 42 16 10 14 35 112 116 6 8 1	277 DJECT DOK salvage Expanded 24 12 48 48 60 132 240 840 504 192 109 168 400 1344 1392 66 96 12	1,203 Est. Loss 16 16 8 32 42 39 85 155 545 316 125 76 125 274 861 908 55 83 10	1,480 Combined salvage & loss 40 40 20 80 90 99 217 395 1,385 820 317 185 293 674 2,205 2,300 121 179 22	592 Ave. cfs Export 4,306 4,347 4,347 4,345 4,356 4,387 4,334 4,371 4,320 4,419 4,490 4,007 2,894 3,582 3,573 3,080 838 808 850	32,136 Acre ft. Export 59,768 60,345 60,674 60,311 60,460 60,896 60,164 60,672 59,966 61,342 62,326 55,619 40,166 49,716 49,759 11,636 11,210 11,801	9 CVP Expanded salvage/ 1000 ac.ft. 0.4 0.4 0.2 0.8 0.8 1.0 2.2 4.0 14.0 8.2 3.1 2.0 4.2 8.0 27.1 32.6 5.7 8.6 1.0	46 CVP Combined salvage & loss per 1000 ac.ft. 0.7 0.7 0.3 1.3 1.5 1.6 3.6 6.5 23.1 13.4 5.1 3.3 7.3 13.6 44.5 53.8 10.4 16.0 1.9	1,429 Vernalis flow (cfs) 2,506 2,456 2,430 2,444 2,365 2,356 2,621 2,393 3,002 2,876 2,345 2,112 1,923 1,681 1,665 2,024 3,382 3,216 3,103
CENTRAL VA week ending date 7-Jan-2007 14-Jan-2007 28-Jan-2007 4-Feb-2007 11-Feb-2007 18-Feb-2007 4-Mar-2007 11-Mar-2007 12-Mar-2007 1-Apr-2007 15-Apr-2007 22-Apr-2007 29-Apr-2007 6-May-2007 13-May-2007 13-May-2007	96 LLEY PRO Total chim Observed 2 1 4 4 5 11 20 70 42 16 10 14 35 112 116 6 8 1	277 DJECT Dok salvage Expanded 24 24 24 48 48 60 132 240 840 504 192 109 168 400 1344 1392 66 96 12 51	1,203 Est. Loss 16 16 8 8 32 42 39 85 155 545 316 125 76 125 274 861 908 55 83 10 42	1,480 Combined salvage & loss 40 40 20 80 90 99 217 395 1,385 820 317 185 293 674 2,205 2,300 121 179 22 93	592 Ave. cfs Export 4,306 4,347 4,371 4,345 4,356 4,387 4,334 4,371 4,320 4,419 4,490 4,007 2,894 3,582 3,573 3,080 838 808 850 852	32,136 Acre ft. Export 59,768 60,345 60,674 60,311 60,460 60,896 60,164 60,672 59,966 61,342 62,326 55,619 40,166 49,716 49,759 11,636 11,210 11,801	9 CVP Expanded salvage/ 1000 ac.ft. 0.4 0.4 0.2 0.8 0.8 1.0 2.2 4.0 14.0 8.2 3.1 2.0 4.2 8.0 27.1 32.6 5.7 8.6 1.0 4.3	46 CVP Combined salvage & loss per 1000 ac.ft. 0.7 0.7 0.3 1.3 1.5 1.6 3.6 6.5 23.1 13.4 5.1 3.3 7.3 13.6 44.5 53.8 10.4 16.0 1.9 7.9	1,429 Vernalis flow (cfs) 2,506 2,456 2,430 2,444 2,365 2,356 2,621 2,393 3,002 2,876 2,345 2,112 1,923 1,681 1,665 2,024 3,382 3,216 3,103 3,291
CENTRAL VA week ending date 7-Jan-2007 14-Jan-2007 28-Jan-2007 4-Feb-2007 11-Feb-2007 18-Feb-2007 4-Mar-2007 11-Mar-2007 12-Mar-2007 1-Apr-2007 22-Apr-2007 29-Apr-2007 29-Apr-2007 13-May-2007 13-May-2007 13-May-2007 21-May-2007 21-May-2007 21-May-2007 21-May-2007 21-May-2007 21-May-2007 21-May-2007 21-May-2007	96 LLEY PRO Total chim Observed 2 1 4 4 5 11 20 70 42 16 10 14 35 112 116 6 8 1 5 16	277 DJECT Dok salvage Expanded 24 24 12 48 48 60 132 240 840 504 192 109 168 400 1344 1392 66 96 12 51 192	1,203 Est. Loss 16 16 16 8 8 32 42 39 85 155 545 316 125 76 125 274 861 908 55 83 10 42 157	1,480 Combined salvage & loss 40 40 20 80 90 99 217 395 1,385 820 317 185 293 674 2,205 2,300 121 179 22 93 349	592 Ave. cfs Export 4,306 4,347 4,371 4,345 4,356 4,387 4,334 4,371 4,320 4,419 4,490 4,007 2,894 3,582 3,573 3,080 838 808 850 852 851	32,136 Acre ft. Export 59,768 60,345 60,674 60,311 60,460 60,896 60,164 60,672 59,966 61,342 62,326 55,619 40,166 49,716 49,759 11,636 11,210 11,801 11,821 10,120	9 CVP Expanded salvage/ 1000 ac ft. 0.4 0.4 0.2 0.8 1.0 2.2 4.0 14.0 8.2 3.1 2.0 4.2 8.0 27.1 32.6 5.7 8.6 1.0 4.3 1.0	46 CVP Combined salvage & loss per 1000 ac.ft. 0.7 0.7 0.3 1.3 1.5 1.6 3.6 6.5 23.1 13.4 5.1 3.3 7.3 13.6 44.5 53.8 10.4 16.0 1.9 7.9 34.5	1,429 Vernalis flow (cfs) 2,506 2,456 2,430 2,444 2,365 2,356 2,621 2,393 3,002 2,876 2,345 2,112 1,923 1,681 1,681 1,682 3,382 3,216 3,103 3,291 2,843
CENTRAL VA week ending date 7-Jan-2007 14-Jan-2007 21-Jan-2007 4-Feb-2007 11-Feb-2007 12-Feb-2007 4-Mar-2007 11-Mar-2007 12-Mar-2007 1-Apr-2007 22-Apr-2007 29-Apr-2007 29-Apr-2007 13-May-2007 13-May-2007 20-May-2007 20-May-2007 27-May-2007 27-May-2007	96 LLEY PRO Total chim Observed 2 1 4 4 5 11 20 70 42 16 10 14 35 112 116 6 8 1 5 16 18	277 DJECT Dok salvage Expanded 24 24 12 48 48 60 132 240 840 504 192 109 168 400 1344 1392 66 96 12 51 192 216	1,203 Est. Loss 16 16 16 8 8 32 42 39 85 155 545 316 125 76 125 274 861 908 55 83 10 42 157 177.4	1,480 Combined salvage & loss 40 40 20 80 90 99 217 395 1,385 820 317 185 293 674 2,205 2,300 121 179 22 93 349	592 Ave. cfs Export 4,306 4,347 4,371 4,345 4,387 4,334 4,371 4,320 4,419 4,490 4,007 2,894 3,582 3,573 3,080 838 808 850 852 851 854	32,136 Acre ft. Export 59,768 60,345 60,674 60,311 60,460 60,896 60,164 60,672 59,966 61,342 62,326 55,619 40,166 49,716 49,759 11,636 11,210 11,801 11,821 10,120 11,848	9 CVP Expanded salvage/ 1000 ac ft. 0.4 0.4 0.2 0.8 0.8 1.0 2.2 4.0 14.0 8.2 3.1 2.0 4.2 8.0 27.1 32.6 5.7 8.6 1.0 4.3 19.0 18.2	46 CVP Combined salvage & loss per 1000 ac.ft. 0.7 0.7 0.3 1.5 1.6 3.6 6.5 23.1 13.4 5.1 3.3 7.3 13.6 44.5 53.8 10.4 16.0 1.9 7.9 34.5 33.2	1,429 Vernalis flow (cfs) 2,506 2,456 2,430 2,444 2,365 2,356 2,621 2,393 3,002 2,876 2,345 2,112 1,923 1,681 1,665 2,024 3,382 3,216 3,103 3,291 2,843 2,527
CENTRAL VA week ending date 7-Jan-2007 14-Jan-2007 21-Jan-2007 4-Feb-2007 11-Feb-2007 25-Feb-2007 4-Mar-2007 11-Mar-2007 18-Mar-2007 18-Mar-2007 25-Mar-2007 25-Mar-2007 25-Apr-2007 29-Apr-2007 29-Apr-2007 13-May-2007 20-May-2007 27-May-2007 27-May-2007 3-Jun-2007	96 LLEY PRO Total chino Observed 2 1 4 4 5 11 20 70 42 16 10 14 35 112 116 6 8 1 5 16 18 15	277 OJECT ook salvage Expanded 24 12 48 48 60 132 240 840 504 192 109 168 400 1344 1392 66 96 12 51 192 216 180	1,203 Est. Loss 16 16 8 32 42 39 85 155 545 316 125 76 125 274 861 908 55 83 10 42 157 177.4	1,480 Combined salvage & loss 40 40 20 80 90 99 217 395 1,385 820 317 185 293 674 2,205 2,300 121 179 22 93 349 393 331	592 Ave. cfs Export 4,306 4,347 4,371 4,345 4,356 4,387 4,334 4,371 4,320 4,419 4,907 2,894 3,582 3,573 3,080 838 808 850 852 851 854 849	32,136 Acre ft. Export 59,768 60,345 60,674 60,311 60,460 60,896 60,164 60,672 59,966 61,342 62,326 53,619 40,166 49,716 49,599 42,759 11,636 11,210 11,801 11,821 10,120 11,848 11,787	9 CVP Expanded salvage/ 1000 ac.ft. 0.4 0.2 0.8 0.8 1.0 2.2 4.0 14.0 8.2 3.1 2.0 4.2 8.0 27.1 32.6 5.7 8.6 1.0 4.3 19.0 18.2 15.3	CVP Combined salvage & loss per 1000 ac.ft. 0.7 0.7 0.3 1.3 1.5 1.6 3.6 6.5 23.1 13.4 5.1 3.3 7.3 13.6 44.5 53.8 10.4 16.0 1.9 7.9 34.5 33.2 28.1	1,429 Vernalis flow (cfs) 2,506 2,456 2,430 2,444 2,365 2,356 2,621 2,393 3,002 2,876 2,345 2,112 1,923 1,681 1,665 2,024 3,382 3,216 3,103 3,291 2,843 2,527 2,161
CENTRAL VA week ending date 7-Jan-2007 21-Jan-2007 28-Jan-2007 4-Feb-2007 11-Feb-2007 25-Feb-2007 4-Mar-2007 11-Mar-2007 18-Mar-2007 18-Mar-2007 25-Mar-2007 25-Apr-2007 26-May-2007 27-May-2007 27-May-2007 3-Jun-2007 10-Jun-2007	96 LLEY PRO Total chime Observed 2 1 4 4 5 11 20 70 42 16 10 14 35 112 116 6 8 1 5 16 18 15 8	277 OJECT ook salvage Expanded 24 12 48 48 60 132 240 840 504 192 109 168 400 1344 1392 66 96 12 51 192 216 180 96	1,203 Est. Loss 16 16 8 32 42 39 85 155 545 316 125 76 125 274 861 908 55 83 10 42 157 177.4 150.71 72.36	1,480 Combined salvage & loss 40 40 20 80 90 99 217 395 1,385 820 317 185 293 674 2,205 2,300 121 179 22 93 349 393 331 168	592 Ave. cfs Export 4,306 4,347 4,371 4,345 4,356 4,387 4,334 4,371 4,320 4,419 4,007 2,894 3,582 3,573 3,080 838 808 850 852 851 854 849 2,012	32,136 Acre ft. Export 59,768 60,345 60,674 60,311 60,460 60,896 60,164 60,672 59,966 61,342 62,326 53,619 40,166 49,716 49,599 42,759 11,636 11,210 11,801 11,821 10,120 11,848 11,787 27,923	9 CVP Expanded salvage/ 1000 ac ft. 0.4 0.2 0.8 0.8 1.0 2.2 4.0 14.0 8.2 3.1 2.0 4.2 8.0 27.1 32.6 5.7 8.6 1.0 4.3 19.0 18.2 15.3 3.4	CVP Combined salvage & loss per 1000 ac.ft. 0.7 0.3 1.3 1.5 1.6 3.6 6.5 23.1 13.4 5.1 3.3 7.3 13.6 44.5 53.8 10.4 16.0 1.9 7.9 34.5 33.2 28.1 6.0	1,429 Vernalis flow (cfs) 2,506 2,436 2,430 2,444 2,365 2,356 2,621 2,393 3,002 2,876 2,345 2,112 1,923 1,681 1,665 2,024 3,382 3,216 3,103 3,291 2,843 2,527 2,161 2,036
CENTRAL VA week ending date 7-Jan-2007 14-Jan-2007 21-Jan-2007 4-Feb-2007 11-Feb-2007 11-Feb-2007 11-Mar-2007 11-Mar-2007 13-Mar-2007 15-Apr-2007 22-Apr-2007 29-Apr-2007 29-Apr-2007 20-May-2007 27-May-2007 27-May-2007 17-Jun-2007 17-Jun-2007	96 LLEY PRO Total chino Observed 2 1 4 4 5 11 20 70 42 16 10 14 35 112 116 6 8 1 1 5 16 18 15 8 0	277 DJECT ook salvage Expanded 24 12 48 48 60 132 240 840 504 192 109 168 400 1344 1392 66 96 12 51 192 216 180 96 0	1,203 Est. Loss 16 16 8 32 42 39 85 155 545 316 125 76 125 274 861 908 55 83 10 42 157 177.4 150.71 72.36	1,480 Combined salvage & loss 40 40 20 80 90 99 217 395 1,385 820 317 185 293 674 2,205 2,300 121 179 22 93 349 393 349 393 331 168	592 Ave. cfs Export 4,306 4,347 4,371 4,345 4,356 4,387 4,334 4,371 4,320 4,419 4,4007 2,894 3,582 3,573 3,080 838 808 850 852 851 854 849 2,012 3,691	32,136 Acre ft. Export 59,768 60,345 60,674 60,311 60,460 60,896 60,164 60,672 59,966 61,342 62,326 53,619 40,166 49,716 49,599 42,759 11,636 11,210 11,801 11,821 10,120 11,848 11,787 27,923 51,235	9 CVP Expanded salvage/ 1000 ac.ft. 0.4 0.2 0.8 0.8 1.0 2.2 4.0 14.0 8.2 3.1 2.0 4.2 8.0 27.1 32.6 5.7 8.6 1.0 4.3 19.0 18.2 15.3 3.4 0.0	CVP Combined salvage & loss per 1000 ac.ft. 0.7 0.3 1.3 1.5 1.6 3.6 6.5 23.1 13.4 5.1 3.3 7.3 13.6 44.5 53.8 10.4 16.0 1.9 7.9 34.5 33.2 28.1 6.0 0.0	1,429 Vernalis flow (cfs) 2,506 2,456 2,430 2,444 2,365 2,356 2,621 2,393 3,002 2,876 2,311 2,923 1,681 1,665 2,024 3,382 3,216 3,103 3,291 2,843 2,527 2,161 2,036 1,627
CENTRAL VA week ending date 7-Jan-2007 14-Jan-2007 21-Jan-2007 4-Feb-2007 11-Feb-2007 11-Feb-2007 4-Mar-2007 11-Mar-2007 13-Mar-2007 15-Apr-2007 25-Apr-2007 29-Apr-2007 29-Apr-2007 13-May-2007 20-May-2007 27-May-2007 3-Jun-2007 10-Jun-2007	96 LLEY PRO Total chime Observed 2 1 4 4 5 11 20 70 42 16 10 14 35 112 116 6 8 1 5 16 18 15 8	277 OJECT ook salvage Expanded 24 12 48 48 60 132 240 840 504 192 109 168 400 1344 1392 66 96 12 51 192 216 180 96	1,203 Est. Loss 16 16 8 32 42 39 85 155 545 316 125 76 125 274 861 908 55 83 10 42 157 177.4 150.71 72.36	1,480 Combined salvage & loss 40 40 20 80 90 99 217 395 1,385 820 317 185 293 674 2,205 2,300 121 179 22 93 349 393 331 168	592 Ave. cfs Export 4,306 4,347 4,371 4,345 4,356 4,387 4,334 4,371 4,320 4,419 4,007 2,894 3,582 3,573 3,080 838 808 850 852 851 854 849 2,012	32,136 Acre ft. Export 59,768 60,345 60,674 60,311 60,460 60,896 60,164 60,672 59,966 61,342 62,326 53,619 40,166 49,716 49,599 42,759 11,636 11,210 11,801 11,821 10,120 11,848 11,787 27,923	9 CVP Expanded salvage/ 1000 ac ft. 0.4 0.2 0.8 0.8 1.0 2.2 4.0 14.0 8.2 3.1 2.0 4.2 8.0 27.1 32.6 5.7 8.6 1.0 4.3 19.0 18.2 15.3 3.4	CVP Combined salvage & loss per 1000 ac.ft. 0.7 0.3 1.3 1.5 1.6 3.6 6.5 23.1 13.4 5.1 3.3 7.3 13.6 44.5 53.8 10.4 16.0 1.9 7.9 34.5 33.2 28.1 6.0	1,429 Vernalis flow (cfs) 2,506 2,430 2,444 2,365 2,356 2,621 2,393 3,002 2,876 2,312 1,923 1,681 1,665 2,024 3,382 3,216 3,103 3,291 2,843 2,527 2,161 2,036

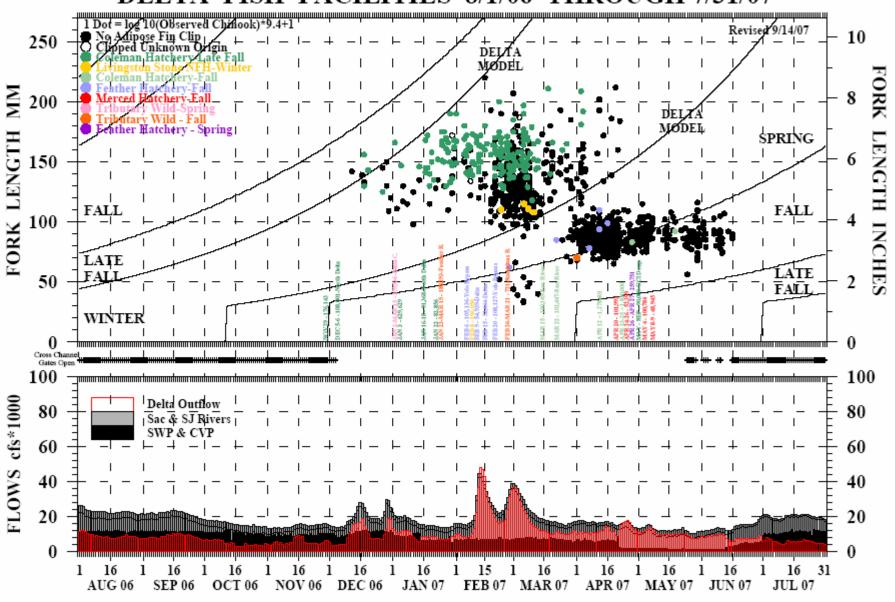








OBSERVED CHINOOK SALVAGE AT THE SWP & CVP DELTA FISH FACILITIES 8/1/06 THROUGH 7/31/07

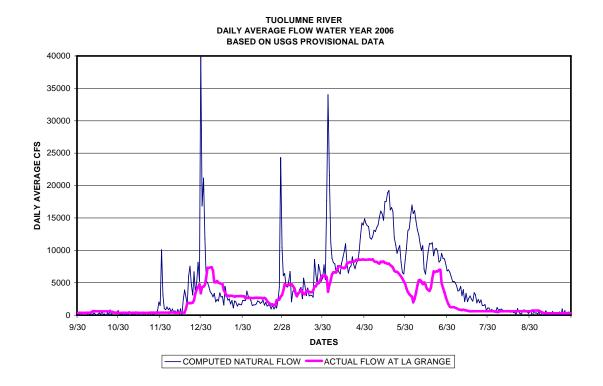


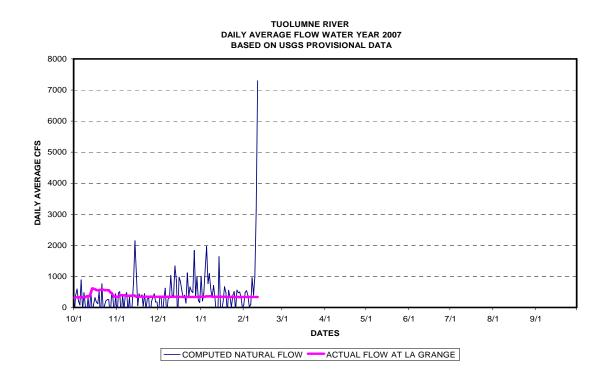
Attachment -A-

Water, Flows, Temperature, and Flow Schedule Correspondence

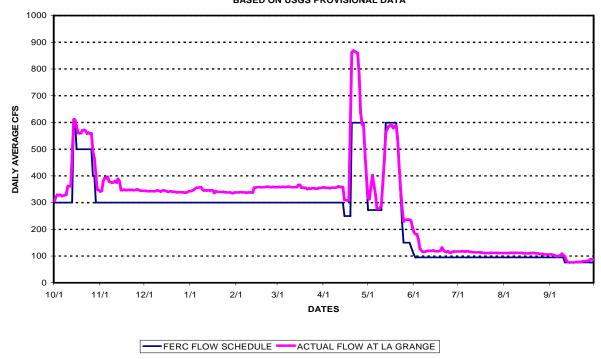
- 1. Graphs of flows, FERC flow schedule, reservoir status, and precipitation data
 - ➤ 2007/2008 Water Years (Oct-Sep) daily average computed natural flow, actual flow, and FERC flow schedule at La Grange
 - 2007/2008 Water Years actual flow: Tuolumne at Modesto, Stanislaus at Ripon, Merced at Cressey, San Joaquin at Stevinson and at Vernalis
 - ➤ 2007/2008 Water Years Don Pedro Reservoir storage
 - ➤ 2007/2008 Precipitation Years (Sep-Aug) watershed precipitation index and snow sensor water content index as percent of average
- 2. Graphs of water temperature and air temperature (WY 2007 is in Report 2007-6)
 - ➤ Water Year 2008 daily average water temperature for Tuolumne and San Joaquin Rivers
 - ➤ Modesto air temperature for Water Year 2008
- 3. Flow schedule correspondence for 2007
 - ➤ 18Apr Initial 2007-2008 fish flow year schedule for 15Apr-31May period
 - ➤ 31May Interim flow schedule starting June 1
 - ➤ 11Sep Final flow schedule
 - ➤ 06Dec2007 Review of 2007 fall flows, including Article 38 45-day period, and update of water year classification

1. Graphs of flows, flow schedule, reservoir status, and precipitation data

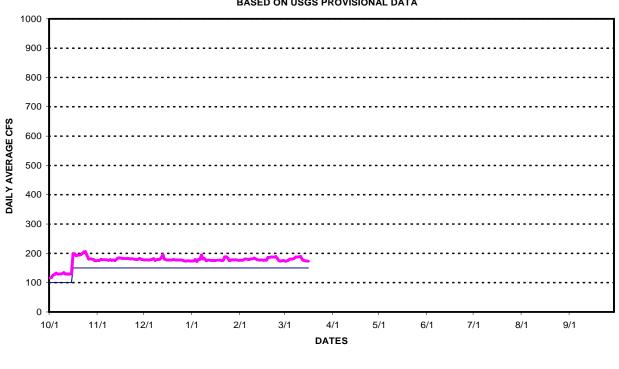




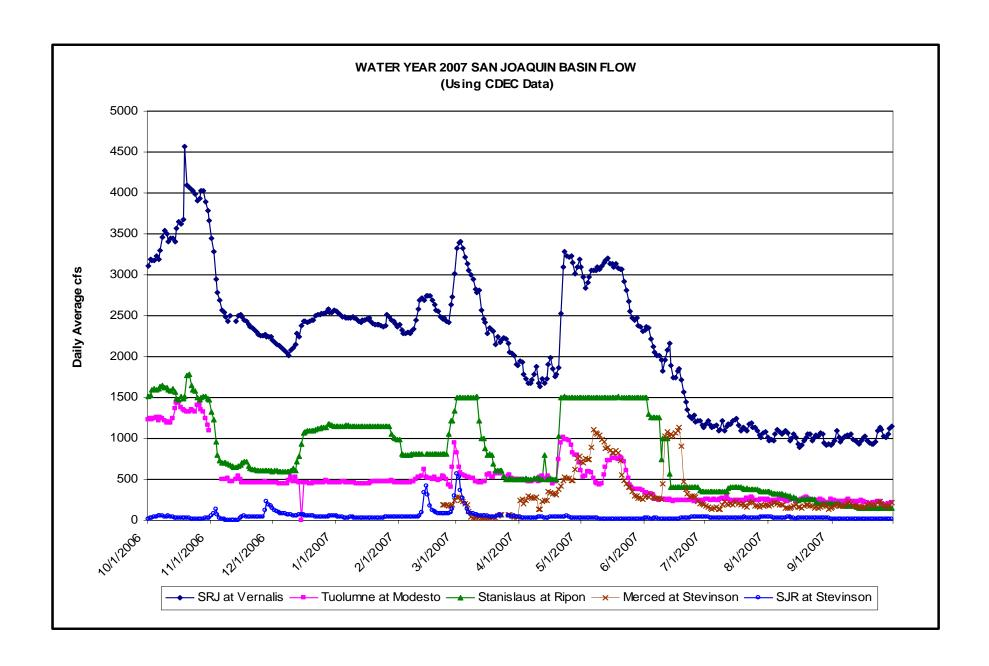
TUOLUMNE RIVER DAILY AVERAGE FLOW WATER YEAR 2007 BASED ON USGS PROVISIONAL DATA

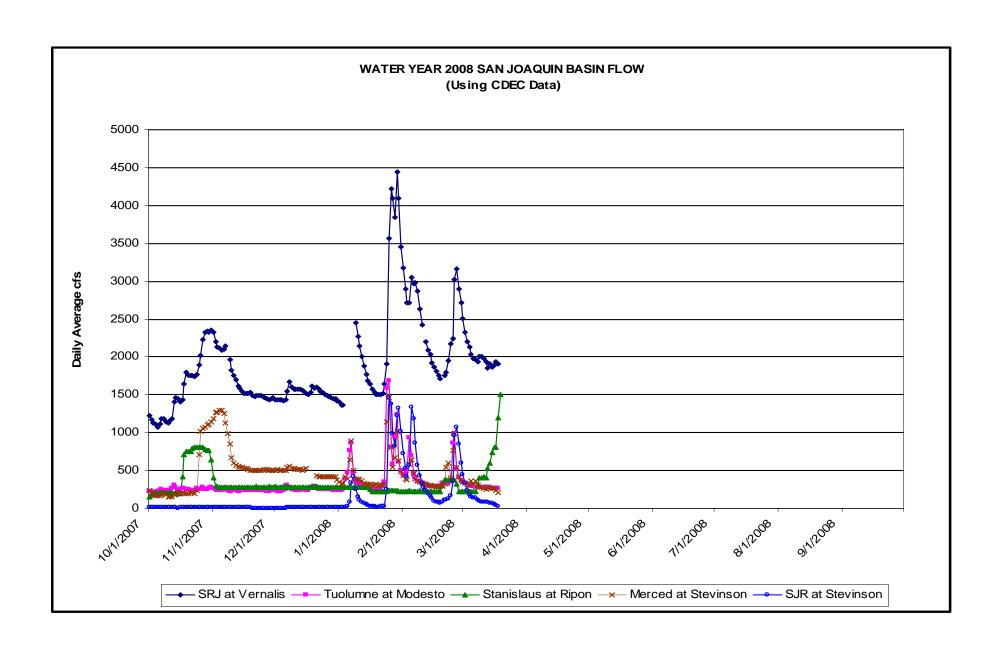


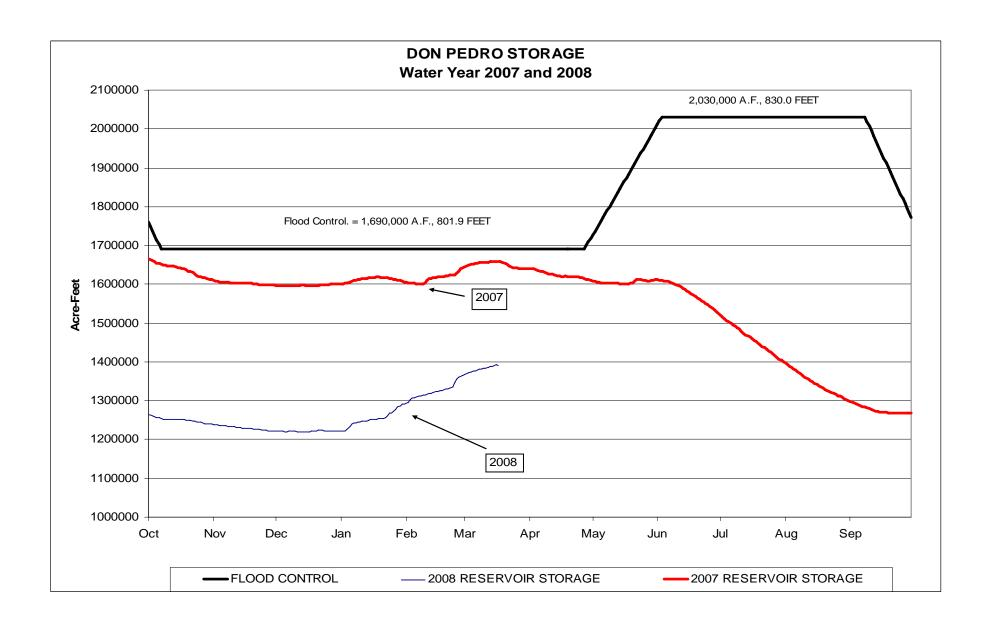
TUOLUMNE RIVER DAILY AVERAGE FLOW WATER YEAR 2008 BASED ON USGS PROVISIONAL DATA

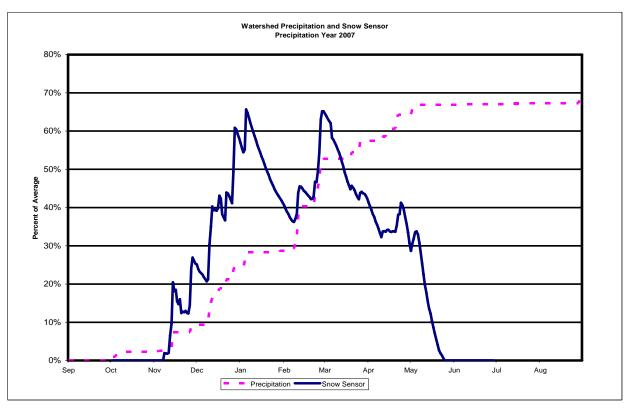


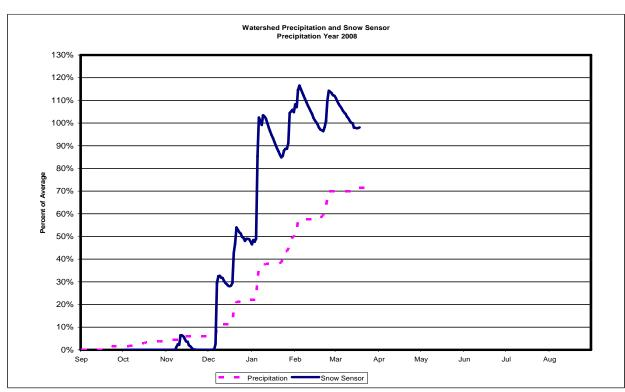
— FERC FLOW SCHEDULE — ACTUAL FLOW AT LA GRANGE





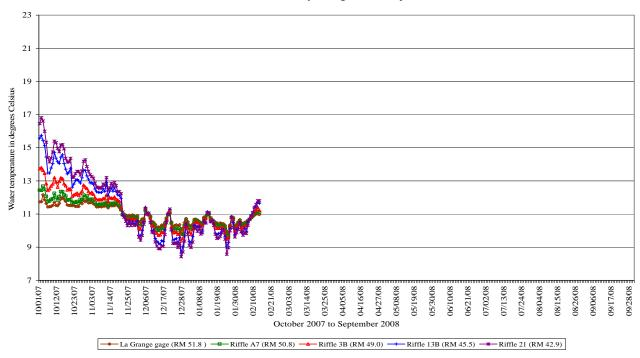




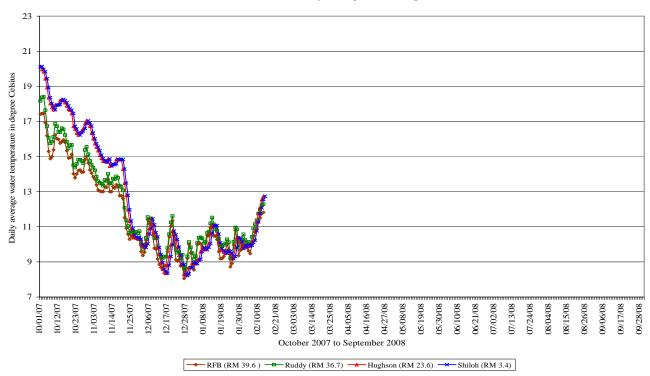


2. Graphs of water temperature and air temperature (WY 2007 is in Report 2007-6)

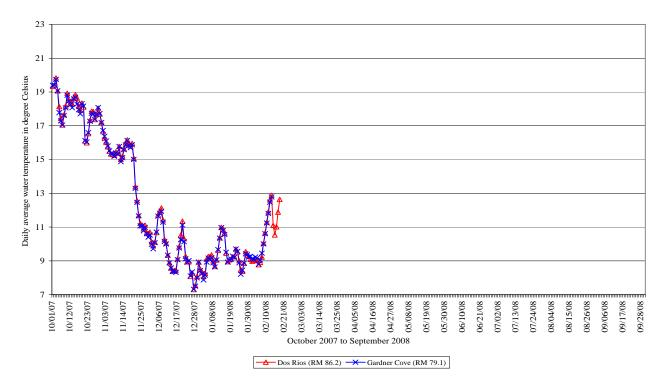
Tuolumne River daily average water temperature



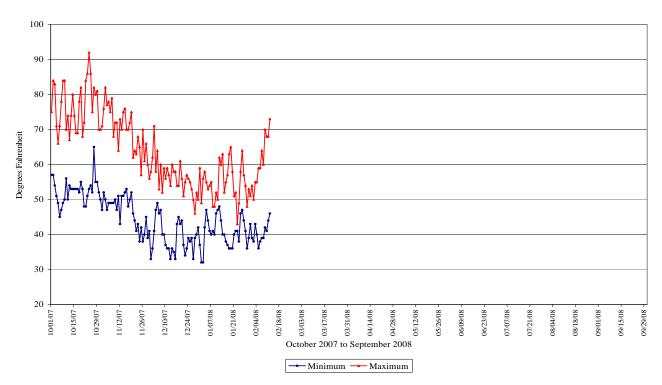
Tuolumne River daily average water temperature



San Joaquin River daily average water temperature



Modesto Air Temperature (Modesto Irrigation District)





April 18, 2007 (via e-mail)

Mr. Dean Marston California Dept. of Fish and Game 1234 E. Shaw Ave. Fresno, CA 93710 Ms. Deborah Giglio U.S. Fish and Wildlife Service 2800 Cottage Way, W-2605 Sacramento, CA 95825

RE: Tuolumne River 2007-2008 FERC Article 37 Flow Schedule for P-2299

Dear Fishery Agency representatives:

In a letter dated January 11, 2007, and pursuant to the 1996 FERC Order, Amended Article 37, I provided to you an updated Water Year Classification Index for determining the volume of scheduled stream flows for the fish flow year based on the San Joaquin Basin 60-20-20 Index.

As you know, the 2007 Water Year is likely to be the driest year since the 1996 FERC Order. The DWR April 1, 2007 60-20-20 San Joaquin Basin Index forecasts were 2,133,183 for 50% exceedence and 1,827,183 for 90% exceedence. The forecasts had dropped to 2,043,183 for 50% exceedence and 1,773,183 for 90% exceedence in the DWR April 10 update. Those latest indices correspond to annual volumes of 119,360 AF (including 32,619 AF outmigration pulse flow) and 110,919 AF (including 20,091 AF outmigration pulse flow) respectively, with additional water based on interpolation above the applicable basin index threshold.

It has been determined that the 2007 Vernalis Adaptive Management Plan (VAMP) is scheduled to begin on April 22, meaning increased La Grange flows must be scheduled to start by April 20 as two days are needed for those flows to reach Vernalis in the San Joaquin River. The Districts have been coordinating a daily flow schedule with your agencies in the VAMP process for the spring pulse flow period. Attached is the Tuolumne River flow schedule for the April 15-May 31 period, utilizing 22,564 AF in spring pulse flow due to the overall dry trend. Later DWR forecast updates will be used to determine the summer flow level starting in June, which appears now to be in the 50-75 cfs range. The annual fish flow year volume will not be available until August after the basin index is finalized.

If you have any questions, please contact Wes Monier at 209-883-8321.

Sincerely,

Assistant General Manager

Water Resources and Regulatory Affairs Administration



C: Larry Weis - TID
Allen Short - MID
Phylis Posey – FERC Secretary

TABLE 1

Tuolumne River Flow Schedule

SCHEDULE FOR 2007 - 2008 Fish Flow Year

			BASE	FLOW			PU	LSE FI	.ow	Γ	ADD	ITIONAL	FLOW	T	OTAL	FERC FLOW
D/	ATE	Number of			ACCUM.				ACCUM.	Γ			ACCUM.			ACCUM.
From:	To:	DAYS	CFS	AF	A,F.		CFS	AF	A.F.	1	CFS	AF	A.F.		CFS	A.F.
15-Apr-2007	15-Apr-2007	1	150	298	298		100	198	198		0	0	0	Г	250	496
16-Apr-2007	16-Apr-2007	1	150	298	595		100	198	397		0	0	0		250	992
17-Apr-2007	17-Apr-2007	1	150	298	893		100	198	595		0	0	0		250	1,488
18-Apr-2007	18-Apr-2007	l l	150	298	1,190		100	198	793		0	0	0		250	1,983
19-Apr-2007	19-Apr-2007	ì	150	298	1,488		100	198	992		0	0	0		250	2,479
20-Apr-2007	20-Apr-2007	1	150	298	1,785		392	778	1,770		56	111	111		599	3,667
21-Apr-2007	21-Apr-2007	1	150	298	2,083		392	778	2,548		56	111	223		599	4,854
22-Apr-2007	22-Apr-2007	1	150	298	2,380		392	778	3,327		56	111	334		599	6,041
23-Apr-2007	23-Apr-2007	1	150	298	2,678		392	778	4,105		56	111	446		599	7,229
24-Apr-2007	24-Apr-2007		150	298	2,975		392	778	4,883		56	111	557		599	8,416
25-Apr-2007	25-Apr-2007	1	150	298	3,273		392	778	5,662		56	HI	669		599	9,603
26-Apr-2007	26-Apr-2007		150	298	3,570		392	778	6,440		56	Ш	780		599	10,791
27-Apr-2007	27-Apr-2007		150	298	3,868		392	778	7,218		56	[1]	892		599	11,978
28-Apr-2007	28-Apr-2007]	150	298	4,165		392	778	7,997		56	111	1003	L	599	13,165
29-Apr-2007	29-Apr-2007	1	150	298	4,463		285	566	8,563		41	81	1084		476	14,110
30-Apr-2007	30-Apr-2007	1	150	298	4,760		196	389	8,952		28	56	1140	L	374	14,853
01-May-2007	01-May-2007		150	298	5,058		107	212	9,164		15	30	1171	L	272	15,393
02-May-2007	02-May-2007	- 1	150	298	5.355		107	212	9,377		15	30	1201	L	272	15,933
03-May-2007	03-May-2007	1	150	298	5,653		107	212	9,589	L	15	30	1231		272	16,473
04-May-2007	04-May-2007	1	150	298	5,950		107	212	9,801		15	30	1262	L	272	17,013
05-May-2007	05-May-2007	1	150	298	6,248	l L.	107	212	10,013		15	30	1292	L	272	17,554
06-May-2007	06-May-2007	1	150	298	6,545		107	212	10,226	Į.	15	30	1323	L	272	18,094
07-May-2007	07-May-2007	1	150	298	6,843		107	212	10,438	L	15	30	1353	_	272	18,634
08-May-2007	08-May-2007	1	150	298	7,140		107	212	10,650	Ļ	15	30	1383	L	272	19,174
09-May-2007	09-May-2007	!	150	298	7,438	-	107	212	10,863	-	15	30	1414	 -	272	19,714
10-May-2007	10-May-2007	<u> </u>	150	298	7.736		107	212	11,075		15	30	1444	L	272	20,255
11-May-2007	11-May-2007		150	298	8,033	_	196	389	11,464	- 1	28	56	1500	-	374	20,997
12-May-2007	12-May-2007	l l	150	298	8,331	-	285	566	12,030	- 1	41	81	1581		476	21,942
13-May-2007	13-May-2007	1	150	298	8,628	-	392	778	12,808	- }	56	111	1693	-	599	23,129
14-May-2007	14-May-2007	<u> </u>	150	298 298	8,926	-	392 392	778	13,587	-	56	111	1804 1916	<u> </u> -	599 599	24,316
15-May-2007	15-May-2007		150		9,223	-	392	778	14,365	-	56	111		-		25,504
16-May-2007 17-May-2007	16-May-2007 17-May-2007	1	150	298 298	9,521	-	392	778 778	15,143	-	56 56	111	2027 2139	-	599 599	26,691 27,878
17-May-2007	17-May-2007 18-May-2007		150	298	10,116	-	392	778	16,700	}	56	111	2139	-	599	29,066
18-May-2007	18-May-2007 19-May-2007		150	298	10,116		392	778	17,478	- }	56	111	2362	-	599	30,253
20-May-2007	20-May-2007		150	298	10,413		392	778	18,257	- }	56	111	2302	-	599	31,440
21-May-2007	20-May-2007 21-May-2007	1	150	298	11,008	-	400	793	19,050	}	0	0	2,473	-	550	32,531
21-May-2007	21-May-2007 22-May-2007		150	298	11,306		275	545	19,030	}	0	0	2,473	-	425	33,374
23-May-2007	23-May-2007		150	298	11,500		175	347	19,396	ŀ	0	0	2,473	-	325	34,019
24-May-2007	24-May-2007		150	298	11,901		75	149	20,091	ŀ	0	0	2,473	 -	225	34,019
25-May-2007	25-May-2007		150	298	12,198		- 0	0	20,091	ł	0	0	2,473	H	150	34,763
26-May-2007	26-May-2007	1	150	298	12,496	-	0	0	20,091	+	0	0	2,473	H	150	35,060
27-May-2007	28-May-2007 27-May-2007	1	150	298	12,496	-	0	0	20,091	}	0	0	2,473	ΙH	150	35,358
28-May-2007	28-May-2007	1	150	298	13.091	⊢	0	0	20,091	- }	0	0	2,473		150	35,655
29-May-2007	29-May-2007	1	150	298	13.388	-	0	0	20,091	- 1	0	0	2,473	-	150	35,953
30-May-2007	30-May-2007	<u>'</u>	135	268	13,656	1 -	0	0	20,091	ŀ	0	0	2,473	l H	135	36,221
31-May-2007	31-May-2007	1	120	238	13,894	-	0	0	20,091	}	0	0	2,473	l ⊢	120	36,459
1 31 - Play 2007	or may 2001	' '	1 '-0'	2.10	1.7.0 94	1 1	١٠	9	20,071	1	0	' '	1 ~,7/3	l L.	120	30,737



May 31, 2007 (via e-mail)

Mr. Bill Loudermilk California Dept. of Fish and Game 1234 E. Shaw Ave. Fresno, CA 93710

Ms. Deborah Giglio U.S. Fish and Wildlife Service 2800 Cottage Way, W-2605 Sacramento, CA 95825

RE: Tuolumne River 2007-2008 FERC Article 37 Flow Schedule for P-2299

Dear Fishery Agency representatives:

A letter dated April 18, 2007, and pursuant to the 1996 FERC Order, Amended Article 37, contained the initial flow schedule for the April 15 through May 31 period of the current Fish Flow Year, encompassing the spring pulse flow period. That schedule was established using the April 10 DWR forecast update for the San Joaquin Basin 60-20-20 Index.

The DWR May 22, 2007 60-20-20 San Joaquin Basin Index forecasts were 2.025183 for 50% exceedence and 1.908183 for 90% exceedence. Those latest indices correspond to annual volumes of 118,339 AF and 114,518 AF respectively, based on interpolation above the applicable basin index threshold.

An interim flow schedule for the remainder of the fish flow year using 117,335 AF (attached) was provided to you by e-mail from Wes Monier on May 18 and we will proceed to use that schedule as of June 1. We will see if further schedule adjustments become necessary as the forecasts and runoff continue. The final annual fish flow year volume will not be available until August when the basin index is finalized.

If you have any questions, please contact Wes Monier at 209-883-8321.

Sincerely,

Robert Nees

Assistant General Manager

Water Resources and Regulatory Affairs Administration

C: Larry Weis - TID Allen Short - MID

Phylis Posey – FERC Secretary



(

TABLE 1 Tuolumne River Flow Schedule

SCHEDULE FOR 2007 - 2008 Fish Flow Year

			BASE	FLOW		1	PUL	SE FLOW	٦	ADD	ITIONAL	L FLOW	TOTAL	FERC FLOW
D,	ATE	Number of			ACCUM.	1	T	ACCUM	1			ACCUM.		ACCUM.
From:	To:	DAYS	CFS	AF	A.F.		CFS	AF A.F.		CFS	AF	A.F.	CFS	A.F.
15-Apr-2007	15-Apr-2007		150	298	298	1	100	198 198	1	0	0	0	250	496
16-Apr-2007	16-Apr-2007	1	150	298	595	1	100	198 397	1	0	0	0	250	992
17-Apr-2007	17-Apr-2007	T	150	298	893	1	100	198 595	1	0	0	0	250	1,488
18-Apr-2007	18-Apr-2007	1 .	150	298	1,190	1	100	198 793	1	0	0	ő	250	1,983
19-Apr-2007	19-Apr-2007	i	150	298	1,488	1	100	198 997		0	0	0	250	2,479
20-Apr-2007	20-Apr-2007	 	150	298	1,785	1	392	778 1,770		56	111	111	599	
21-Apr-2007	21-Apr-2007	 	150	298	2,083	-	392		┨					3,667
22-Apr-2007	22-Apr-2007	 	150	298		-	392		4	56	111	223	599	4,854
23-Apr-2007		 			2,380	- 1			4	56	111	334	599	6,041
	23-Apr-2007		150	298	2,678	4	392	778 4,105	4	56	111	446	599	7,229
24-Apr-2007	24-Apr-2007		150	298	2,975	1	392	778 4,883	1	36	111	557	599	8,416
25-Apr-2007	25-Apr-2007		150	298	3,273	1	392	778 5,662	Ţ	56	111	669	599	9,603
26-Apr-2007	26-Apr-2007	<u> </u>	150	298	3,570		392	778 6,440	1	56	111	780	599	10,791
27-Apr-2007	27-Apr-2007		150	298	3,868		392	778 7,218	1	36	111	892	599	11,978
28-Apr-2007	28-Apr-2007	Ī	150	298	4,165		392	778 7,997]	56	111	1003	599	13,165
29-Apr-2007	29-Apr-2007		150	298	4,463		285	566 8,563]	41	81	1084	476	14,110
30-Apr-2007	30-Apr-2007	1	150	298	4,760	1	196	389 8,952	1	28	56	1140	374	14,853
01-May-2007	01-Hay-2007	1	150	298	5,058	1	107	212 9,164	1	15	30	1171	272	15,393
02-Hay-2007	02-May-2007	1	150	298	5,355	1	107	212 9,377	1	15	30	1201	272	15,933
03-May-2007	03-Hay-2007	ī	150	298	5,653	1	107	212 9,589	1	15	30	1231	272	16,473
04-May-2007	04-Hay-2007	l i	150	298	5,950	1 1	107	212 9,801	1	15	30	1262	272	17,013
05-May-2007	05-May-2007		150	298	6,248	1 1	107	212 10,013	1	15	30	1292	272	17,554
06-May-2007	06-Hay-2007		150	298	6,545	1	107	212 10,013	1	15	30	1323	272	18,094
07-May-2007	07-Hay-2007	l i	150	298	6,843	1	107	212 10,438	1	15	30	1353	272	18,634
08-May-2007	08-Hay-2007	 	150	298	7,140	1	107	212 10,436	1	15	30	1383	272	19,174
09-May-2007	09-May-2007	i	150	298	7,438	1 1	107	212 10,863	┨	15	30	1414	272	
10-May-2007	10-May-2007	 	150	298	7,736	1 1	107	212 11.075	1	15	30	1444	272	19,714
11-May-2007	11-May-2007	i i	150	298	8.033	}	106		-					20,255
12-May-2007	12-Hay-2007	i i	150	298		łΙ	285		4	28	56	1500	374	20,997
13-May-2007		<u>'</u>			8,331	1 1		566 12,030	4	41	81	1581	476	21,942
14-May-2007	13-Hay-2007		150	298	8,628	1 1	392	778 12,808	-	56	111	1693	599	23,129
15-Hay-2007	14-May-2007	!	150	298	8,926	l I	392	778 13,587	1	56	111	1804	599	24,316
	15-May-2007		150	298	9,223	1 1	192	778 14,365	1	56	111	1916	599	25,504
16-Hay-2007	16-Hay-2007	1	150	298	9,521	(I	392	778 15,143	Ţ	56	111	2027	599	26,691
17-May-2007	17-May-2007	<u> </u>	150	298	9,818		392	778 15,922	ļ	56	111	2139	599	27.878
18-May-2007	18-Hay-2007		150	298	10,116	1 1	392	778 16,700	1	56	111	2250	599	29,066
19-May-2007	19-Hay-2007		150	298	10.413		392	778 17,478]	56	111	2362	599	30,253
20-May-2007	20-Nay-2007		150	298	10,711	1 1	392	778 18,257]	56	111	2473	599	31,440
21-May-2007	21-Hay-2007		150	298	11,008		400	793 19,050	j	0	0	2,473	550	32,531
22-May-2007	22-Hay-2007	1	150	298	11,306) (275	545 19,596]	0	0	2,473	425	33,374
23-May-2007	23-Nay-2007	1	150	298	11,603] [175	347 19,943]	0	0	2,473	325	34,019
24-Hay-2007	24-Hay-2007	1	150	298	11,901] [75	149 20,091]	0	0	2,473	225	34,465
25-May-2007	25-Nay-2007	1	150	298	12,198		0	0 20,091	1	0	0	2,473	150	34,763
26-May-2007	26-Hay-2007	1	150	298	12,496] {	0	0 20,091	1	0	. 0	2,473	150	35,060
27-Hay-2007	27-Hay-2007	1	150	298	12,793	1 1	0	0 20,091	1	0	0	2,473	150	35,358
28-May-2007	28-Nay-2007	1	150	298	13,091	1	0	0 20,091	1	0	0	2,473	150	35,655
29-Hay-2007	29-Hay-2007	1 ,	150	298	13,388	lÌ	0	0 20,091	1	0	0	2,473	150	35,953
30-Hay-2007	30-May-2007	Ti	1.35	268	13,656	1 1	0	0 20,091	1	0	0	2,473	135	36,221
31-May-2007	31-Hay-2007	1	100	198	13,855	l t	ō	0 20,091	1	20	40	2,513	120	36,459
01-Jun-2007	01-Jun-2007	- 1	80	159	14,013	1	0	0 20,091	1	25	50	2,562	105	36,667
02-Jun-2007	02-Jun-2007	i	75	149	14,162	l I	ŏ	0 20.091	1	20	40	2,602	95	36,855
03-Jun-2007	03-Jun-2007	1	60	119	14,281		0	0 20,091	i	35	69	2,671	95	37,044
04-Jun-2007	04-Jun-2007	i	50	99	14,380	}	0	0 20,091	1	15	89	2,761	95	37,232
05-Jun-2007	30-Jun-2007	26	50	2,579	16,959	}	0	0 20,091	l	45	2,321	5.081	95	42,131
01-Jul-2007	31-Jul-2007	31	50	3,074	20,033	;	- 6	0 20,091	ł	45				
01-Aug-2007	31-Aug-2007	31	50	3,074			- 0		ł		2,767	7.848	95	47,973
01-Sep-2007		30			23,107				ł	4.1	2,767	10.615	95	53,814
	30-Sep-2007		50	2,975	26,083		0	0 20.091	Į	45	2,678	13,293	95	59,467
01-0ct-2007	13-0ct-2007	13	100	2.579	28,661		0	0 20,091	Į	25	645	13,937	125	62.690
	15-Oct-2007	2	H.O	397	29.058		0	0 20,091	1	2.5	99	14,037	125	63,186
16-Oct-2007	26-Oct-2007	- 11	150	3.273	32,331	L	0	0 20,091		0	0	14,037	150	66,459
27-0ct-2007	28-Oct-2007	2	150	595	32,926	[0	0 20,091		0	0	14,037	150	67,054
29-Oct-2007	29-Oct-2007	1	150	298	33,223		0	0 20,091		0	0	14.037	150	67.351
30-Oct-2007	30-0ct-2007	T	150	298	33.521	[0	0 20,091	Ì	0	0	14,037	150	67,649
31-Oct-2007	31-Oct-2007	1	150	298	33.818	[0	0 20,091]	Ö	0	14,037	150	67,946
01-Nov-2007	16-Nov-2007	16	150	4,760	38,579		0	0 20,091	1	0	- 6	14,037	150	72,707
17-Nov-2007	30-Nov-2007	14	150	4,165	42,744	h	- 0	0 20.091		0	ő	14,037	150	76,872
01-Dec-2007	31-Dec-2007	31	150	9,223	51,967	h	ő	0 20,091	1	0	0	14,037	150	86.095
01-Jan-2008	31-Jan-2008	31	150	9.223	61,190	l h	- 6	0 20,091		0	0	14.037	150	95,318
01-Feb-2008	29-Feb-2008	29	150	8,628	69,818	 	- 8	0 20,091		0	0	14,037	150	103,946
01-Mar-2008	31-Mar-2008	31	150	9,223	79,041	 	- 6	0 20,091						
01-Apr-2008	14-Apr-2008	14	150	4,165						0	0	14,037	150	113.169
No. of days	11-UNE-5008				83,207	- 1	0	0 20,091	1	0	0	14,037	150	117,335
No. or days		300	(April 15 through Apr	H 14)										

¹ cfs day = 1.983471 acre-feet (af)

Name: 1. Daxed on 60-20-20 tables in 2343.183

July 31, 1996 FERC Order Flow Interpolated as 119,360 AF fish flow year requirement.

2. The pulse flows are a target that represents a daily average.



September 11, 2007 (via e-mail)

Mr. Bill Loudermilk California Dept. of Fish and Game 1234 E. Shaw Ave. Fresno, CA 93710

Bruce Oppenheim National Marine Fisheries Service 650 Capitol Mall, Suite 8-300 Sacramento, CA 95814-4708 Ms. Deborah Giglio U.S. Fish and Wildlife Service 2800 Cottage Way, W-2605 Sacramento, CA 95825

RE: Tuolumne River 2007-2008 FERC Article 37 Flow Schedule for P-2299

Dear Fishery Agency representatives:

A letter, dated May 31, 2007, attached for your reference, contained a revised flow schedule for the current Fish Flow Year based on the May 22 Department of Water Resources (DWR) forecast update for the San Joaquin Basin 60-20-20 Index. That interim schedule used 117,335 acre-feet of annual volume.

As you know, the final 60-20-20 San Joaquin Basin Index is not available until August of each year. Therefore, all flows prior to August are based upon index estimates when the 60-20-20 San Joaquin Basin Index is below average. TID notified the California Department of Fish and Game (CDFG), the U.S. Fish and Wildlife Service (FWS), and the National Marine Fisheries Service (NMFS) on July 26 that the estimated final 60-20-20 San Joaquin Basin Index would result in a reduction of an approximate 1,500 acre-feet in the annual volume and a revised schedule was proposed. A similar notification and schedule was also provided on July 31 and another notification and request for input was sent by TID on August 1. TID provided the fishery agencies with notification on August 13 of the final annual flow volume of 115,836 acrefeet based on the final 2007 60-20-20 San Joaquin Basin Index of 1,957,604 (Median Critical Year) using DWR runoff data through July.

CDFG, FWS, and NMFS staff have been in communication about the flow schedule with Mr. Monier at TID and, based on that communication, the flow schedule which started June 1st has remained in place. NMFS requested the existing rate of flow continue, with FWS deferring to NMFS (confirmed on August 9th). It is our understanding that CDFG requested that any flows above the base flow be moved to outside of the summer period.

Based on the lower final index, a revised flow schedule using the 115,836 AF was provided for comment, by e-mail, from Mr. Monier on August 29. Mr. Monier also indicated in the email that winter flows could be further adjusted to provide a fall pulse flow, should the fishery agencies



desire to do so. In transmitting the proposed modifications, Mr. Monier indicated that if no comments were received, the proposed schedule would be implemented. NMFS has agreed by phone today with the revised schedule (attached). In addition the NMFS is in favor of developing a fall pulse flow by adjusting the base flows after October 15. NMFS will discuss the concept with the FWS and CDFG. No additional comments were received from CDFG, so that proposed schedule (Table 2 attached) is now in effect. Note that the only changes from the prior schedule in effect since the beginning of June, are 76 cfs (instead of 95 cfs) for the September 11-30 period and 100 cfs (instead of 125 cfs) for the period of October 1-15 to adjust to the lower annual volume.

If you have any questions, please contact Wes Monier at 209-883-8321.

Sincerely,

Randy C. Baysinger, P.E. Assistant General Manager

Power Supply Administration

Rad CBg

C: Larry Weis - TID Allen Short - MID

FERC Secretary Stacy Li – NMFS

TABLE 2

Tuolumne River Flow Schedule SCHEDULE FOR 2007 - 2008 Fish Flow Year

14-6pt-2007																	
DATE Number of Rem To DAYS CS			r	म	nw		г т				ritica		r Adinete	d Flow	T/	1 181	FERC Flow
Press	D/	ATE	Number of	111	<u> </u>	ACCUM.		T	ugraino			Otto	a Aujuste		<u>-</u>	, ai	
1-6pc-2007 16-Apc-2007 1 150 294 595 100 198 397 0 0 0 0 220 198 11-Apc-2007 1 150 298 1,300 100 198 297 0 0 0 0 220 1,301 13-Apc-2007 1 150 298 1,300 100 199 795 0 0 0 0 0 220 1,301 13-Apc-2007 1 150 298 1,300 100 199 795 0 0 0 0 0 220 1,301 13-Apc-2007 1 150 298 1,301 130 1		To:		CFS	AF	1	CF	s	AF			CFS	AF	A.F.	CF	s	
17-pg-2007 17-pg-2007 1 150 298 150 198 295 0 0 0 0 220 1,88 130 198 295 1 1 1 1 1 1 1 1 1								_									496
18-hg-2007															_	_	992
19-hg-2007																	
22-hgr-2007																	
22-hgp-2007																_	
22-Apr-2007 22-Apr-2007 1 350 238 2,589 392 778 4,581 56 111 344 599 6,64																_	4,854
22-hgr-2007 22-hgr-2007 1 150 238 3,733 392 778 5,62 56 111 357 599 8,110 22-hgr-2007 22-hgr-2007 1 300 238 3,730 392 778 5,64 56 111 780 599 10,790 22-hgr-2007 1 300 238 3,570 392 778 5,64 56 111 780 599 10,790 22-hgr-2007 1 300 238 3,500 392 778 7,84 5,44 5 5 111 780 599 10,790 22-hgr-2007 1 300 238 3,500 392 778 7,84 5,40 5 111 780 599 11,770 22-hgr-2007 22-hgr-2007 1 300 238 4,165 392 778 7,977 3 5 111 100 300 300 300 300 300 300 300 300		22-Apr-2007	i	150	298	2,380	3	92	778			56	111	334	55	9	6,041
22-hgr-2007																	7,229
26-bg-2007 26-bg-2007 1 150 298 3,570 392 778 6,440 56 111 750 599 10,779 26-bg-2007 27-bg-2007 1 150 298 4,463 392 778 7,797 36 111 150 399 11,771 26-bg-2007 29-bg-2007 1 150 298 4,463 392 778 7,797 36 111 150 399 11,771 36-bg-2007 29-bg-2007 1 150 298 4,463 395 3,568 36 36 36 36 36 36 36																	8,416
27-hg-2007 28-hg-2007 1 150 298 3,888 392 787 7,218 55 111 1003 599 13,165 28-hg-2007 28-hg-2007 1 150 298 4,463 285 566 8,563 44 81 1008 476 (44.11) 28-hg-2007 01-hg-2007 1 150 298 4,760 107 212 9,164 15 30 1171 272 15,381 10 298 5,585 107 212 9,164 15 30 1171 272 15,381 10 298 5,585 107 212 9,164 15 30 1171 272 15,381 10 298 5,585 107 212 9,164 15 30 1171 272 15,381 10 298 5,585 107 212 9,164 15 30 1171 272 15,381 10 298 5,585 107 212 9,164 15 30 1171 272 15,381 10 298 5,585 10 298 298 298 298 298 298 298 298 298 298																	
28-pg-2007																	
29-pg-2007 29-pg-2007 1 130 298 4,460 197 312 9,164 191 1094 476 [41,11] 30-hg-2007 01-hg-2007 1 150 298 5,555 107 212 9,164 15 30 117 272 15,93 03-hg-2007 02-hg-2007 1 150 298 5,555 107 212 9,164 15 30 117 272 15,93 03-hg-2007 02-hg-2007 1 150 298 5,555 107 212 9,359 15 30 1201 272 15,93 03-hg-2007 04-hg-2007 1 150 298 5,555 107 212 9,359 15 30 1201 272 15,93 03-hg-2007 04-hg-2007 1 150 298 5,555 107 212 9,359 15 30 1201 272 15,93 03-hg-2007 04-hg-2007 1 150 298 5,555 107 212 9,359 15 30 1201 272 15,93 03-hg-2007 04-hg-2007 1 150 298 6,261 107 212 10,011 15 30 1262 277 17301 03-hg-2007 05-hg-2007 1 150 298 6,261 107 212 10,011 15 30 1262 277 17301 03-hg-2007 05-hg-2007 1 150 298 7,488 107 212 10,011 15 30 1262 277 17301 03-hg-2007 05-hg-2007 1 150 298 7,488 107 212 10,015 15 30 1212 10,011 15 15 30 1212 11,011 15 15	<u> </u>																13,165
02-May-2007 02-May-2007 1 150 298 5,658 107 212 9,187 30 1101 272 15,39; 03-May-2007 02-May-2007 1 150 298 5,653 107 212 9,889 15 30 1201 272 15,39; 03-May-2007 04-May-2007 1 150 298 5,653 107 212 9,889 15 30 1221 272 16,47; 05-May-2007 04-May-2007 1 150 298 5,653 107 212 9,889 15 30 1224 272 17,65; 05-May-2007 04-May-2007 1 150 298 6,543 107 212 10,215 133 133 1323 272 18,63; 06-May-2007 06-May-2007 1 150 298 6,543 107 212 10,488 15 30 1333 272 18,63; 07-May-2007 08-May-2007 1 150 298 7,488 107 212 10,650 153 30 1333 272 18,63; 08-May-2007 08-May-2007 1 150 298 7,488 107 212 10,650 153 30 1333 272 19,71; 09-May-2007 10-May-2007 1 150 298 7,786 107 212 10,650 153 30 1444 272 19,71; 09-May-2007 10-May-2007 1 150 298 7,786 107 212 10,650 153 30 1444 272 20,723 11-May-2007 10-May-2007 1 150 298 7,786 107 212 11,673 135 30 1444 272 20,723 11-May-2007 1 150 298 7,366 307 278 16,720 278 178	29-Apr-2007		. 1	150	298	4,463	2	35	566	8,563			81	1084	4	76	14,110
03-Hay-2007 03-Hay-2007 1 150 298 5,553 107 212 9,589 30 1201 272 1533. 03-Hay-2007 03-Hay-2007 1 150 298 5,653 107 212 9,869 15 30 1221 272 1647. 04-Hay-2007 05-Hay-2007 1 150 298 6,268 107 212 10,013 15 30 1292 272 1720. 05-Hay-2007 05-Hay-2007 1 150 298 6,268 107 212 10,028 15 30 1292 272 1720. 05-Hay-2007 07-Hay-2007 1 150 298 6,268 107 212 10,028 15 30 1393 272 18,09 07-Hay-2007 07-Hay-2007 1 150 298 6,268 107 212 10,048 15 30 1393 272 18,09 08-Hay-2007 09-Hay-2007 1 150 298 7,488 107 212 10,685 15 30 1393 272 18,09 09-Hay-2007 10-Hay-2007 1 150 298 7,488 107 212 10,685 15 30 1444 272 10,714 11,149,2007 11-Hay-2007 1 150 298 7,388 107 212 10,685 15 30 1444 272 10,714 11,149,2007 11-Hay-2007 1 150 298 8,033 196 330 11,644 272 20,255 12,499-2007 1 150 298 8,033 1265 350 11,644 272 20,255 12,499-2007 1 150 298 8,033 285 566 12,030 41 18 1381 476 21,444 272 20,255 11,449,2007 13-Hay-2007 1 150 298 8,033 392 778 13,487 56 111 193 599 2,243 11,449,2007 15-Hay-2007 1 150 298 9,253 392 778 13,487 56 111 193 599 2,243 11,449,2007 15-Hay-2007 1 150 298 9,253 392 778 13,487 56 111 193 599 2,243 11,449,2007 15-Hay-2007 1 150 298 9,253 392 778 13,487 56 111 193 599 2,243 11,449,2007 1 150 298 9,253 392 778 13,487 56 111 193 599 2,243 11,449,2007 1 150 298 9,243 13,440 599 2,243 11,449,2007 1 150 298 9,243 13,440 599 2,24																	14,853
03-18ay-2007 03-18ay-2007 1 150 0298 5,853 107 212 9,861 15 30 1221 272 17.05. 05-18ay-2007 04-18ay-2007 1 150 0298 5,850 107 212 9,861 15 30 1262 272 17.05. 05-18ay-2007 04-18ay-2007 1 150 0298 6,843 107 212 10,026 15 30 1232 272 18.06. 07-18ay-2007 05-18ay-2007 1 150 0298 6,843 107 212 10,865 13 30 1333 272 18.06. 07-18ay-2007 08-18ay-2007 1 150 0298 6,843 107 212 10,865 13 30 1333 272 18.06. 08-18ay-2007 08-18ay-2007 1 150 0298 7,186 107 212 10,865 15 30 1333 272 18.06. 08-18ay-2007 10-18ay-2007 1 150 0298 7,736 107 212 10,865 15 30 1444 272 19.71. 08-18ay-2007 11-18ay-2007 1 150 0298 7,736 107 212 10,865 15 30 1444 272 10.05. 11-18ay-2007 11-18ay-2007 1 150 0298 7,376 107 212 11,075 15 30 1444 1272 10.05. 11-18ay-2007 12-18ay-2007 1 150 0298 8,313 196 339 11,464 28 56 1500 374 20.09. 11-18ay-2007 12-18ay-2007 1 150 0298 8,313 196 339 11,464 128 56 1500 374 20.09. 11-18ay-2007 11-18ay-2007 1 150 0298 8,313 196 339 11,464 128 1581 11 1603 399 23,121 11-18ay-2007 11-18ay-2007 1 150 0298 8,313 196 339 11,464 128 56 111 1603 399 23,121 11-18ay-2007 11-18ay-2007 1 150 0298 8,250 392 778 11,867 56 111 1603 399 23,121 11-18ay-2007 11-18ay-2007 1 150 0298 8,250 392 778 11,867 56 111 1603 399 23,121 11-18ay-2007 11-18ay-2007 1 150 0298 8,250 392 778 11,867 56 111 1603 399 23,121 11-18ay-2007 11-18ay-2007 1 150 0298 10,131 392 778 16,000 394 111 1003 399 23,121 11-18ay-2007 11-18ay-2007 1 150 0298 10,131 392 778 16,000 394 111 1003 399 23,121 11-18ay-2007 1 150 0298 10,131 392 778 16,000 394 111 1003 399 23,121 11-18ay-2007 1 150 0298 11,001 392 778 16,000 394 111 2009 399 13,448 100 300 300 300 300 300 300 300 300 300																	15,393
05-Hay-2007 05-Hay-2007 1 150 298 5,930 107 212 8,961 13 30 1262 277 17,000 17,000 17,000 10 150 298 6,484 107 212 10,013 13 30 1262 277 17,000 17,000 17,000 10 150 298 6,484 107 212 10,013 15 30 1323 277 18,000 18,000 18,000 19,000 19,000 10 150 298 7,140 107 212 10,026 15 30 1333 277 18,000 18,000 18,000 19,00																	
06-Hay-2007 06-Hay-2007 1 150 298 6,248 107 212 10,013 15 30 1292 277 17.55 17.60 17.6																	
0-May-2007 0-May-2007 1 150 298 6,445 107 212 10,248 15 30 1323 772 18,00- 0-May-2007 0-May-2007 1 150 298 7,140 107 212 10,638 15 30 1353 272 18,00- 0-May-2007 0-May-2007 1 150 298 7,386 107 212 10,638 15 30 1353 272 18,00- 0-May-2007 0-May-2007 1 150 298 7,386 107 212 10,639 15 30 1344 272 19,171 10- 11-May-2007 1 1-May-2007 1 150 298 7,386 107 212 10,636 15 30 1444 272 19,171 10- 11-May-2007 1 1-May-2007 1 150 298 6,381 165 1212 10,638 15 30 1444 272 20,255 12-May-2007 1 1-May-2007 1 150 298 6,381 165 139 11,644 272 20,255 12-May-2007 1 150 298 6,286 392 778 12,808 11,641 1804 399 24,314 13-May-2007 1 150 298 6,286 392 778 12,808 111 1604 399 24,314 13-May-2007 1 150 298 9,251 392 2778 14,855 111 1604 399 24,314 13-May-2007 1 150 298 9,251 392 778 14,855 111 1604 399 24,314 13-May-2007 1 150 298 9,321 392 778 14,855 111 1604 399 24,314 13-May-2007 1 150 298 9,321 392 778 14,365 111 1207 399 26,609 13-May-2007 1 150 298 9,321 392 778 15,543 56 111 1207 399 26,609 13-May-2007 1 150 298 10,116 392 778 16,500 56 111 200 399 20,600 13-May-2007 1 150 298 10,116 392 778 16,500 56 111 200 399 20,600 13-May-2007 1 150 298 10,116 392 778 16,500 56 111 200 399 20,600 13-May-2007 1 150 298 10,116 392 778 16,500 56 111 200 399 20,600 13-May-2007 1 150 298 11,306 392 778 16,500 56 111 200 399 20,600 13-May-2007 1 150 298 11,306 300																	17,554
09-Hsy-2007	06-May-2007	06-May-2007	1	150	298	6,545		07	212	10,226		15	30	1323	2	/2	18,094
10-Hay-2007 10-May-2007 1 150 298 7,438 107 212 10,853 15 30 1414 272 19,771 10-Hay-2007 1 150 298 5,033 11-Hay-2007 1 11-Hay-2007 1 150 298 5,033 12-Hay-2007 1 150 298 5,033 12-Hay-2007 1 150 298 5,033 12-Hay-2007 1 150 298 13,31 285 566 12,000 374 20,935 13-Hay-2007 1 150 298 8,628 1300 379 13-Hay-2007 1 150 298 13,000 13-Hay-2007 1 150 298 13,000 13-Hay-2007 1 150 298 10,116 399 27.Hay-2007 1 150 298 10,116 399 32-Hay-2007 1 150 298 10,116 392 378 15,220 366 111 23-Hay-2007 1 150 298 10,116 392 378 15,220 366 111 23-Hay-2007 1 150 298 10,116 392 378 15,220 366 111 23-Hay-2007 1 150 298 10,116 392 378 15,220 366 111 23-Hay-2007 2 1-Hay-2007 2 1-Hay-2007 2 1-Hay-2007 2 1-Hay-2007 2 1-Hay-2007 2 1-Hay-2007 1 150 298 11,000 400 393 15,050 0 2 2,473 353 33,31 383 380																	18,634
10-May-2007																	19,174
11-May-2007																	
12-May-2007																	
14-May-2007																	21,942
15-May-2007																	23,129
16-May-2007																	24,316
17-May-2007																	
18-Hay-2007																	
19-May-2007 19-May-2007 1 150 298 10,413 392 778 17,478 56 111 2362 599 30,235 20-May-2007 1 150 298 11,008 400 793 19,050 0 0 2,473 559 53,346 22-May-2007 1 150 298 11,008 275 345 19,596 0 0 2,473 425 33,377 22-May-2007 1 150 298 11,008 275 345 19,596 0 0 2,473 425 33,377 22-May-2007 1 150 298 11,001 175 149 20,091 0 0 2,473 225 34,405 22-May-2007 1 150 298 11,001 75 149 20,091 0 0 2,473 225 34,405 22-May-2007 1 150 298 12,198 0 0 20,091 0 0 2,473 225 34,405 22-May-2007 24-May-2007 1 150 298 12,198 0 0 20,091 0 0 2,473 225 34,405 22-May-2007 24-May-2007 1 150 298 12,198 0 0 20,091 0 0 2,473 150 35,506 22-May-2007 1 150 298 12,198 0 0 20,091 0 0 2,473 150 35,506 22-May-2007 1 150 298 13,091 0 0 20,091 0 0 2,473 150 35,506 22-May-2007 1 150 298 13,091 0 0 20,091 0 0 2,473 150 35,506 22-May-2007 1 150 298 13,081 0 0 20,091 0 0 2,473 150 35,506 22-May-2007 1 150 298 13,081 0 0 20,091 0 0 2,473 150 35,505 22-May-2007 1 150 298 13,081 0 0 20,091 0 0 2,473 150 35,505 22-May-2007 1 150 298 13,081 0 0 20,091 0 0 2,473 150 35,505 22-May-2007 1 150 298 13,083 0 0 20,091 0 0 2,473 150 35,505 22-May-2007 1 150 298 13,083 0 0 20,091 0 0 2,473 150 35,505 22-May-2007 1 150 298 13,083 0 0 20,091 0 0 2,473 150 35,505 22-May-2007 1 150 298 13,083 0 0 20,091 0 0 2,473 150 35,505 22-May-2007 1 150 298 13,083 0 0 20,091 0 0 2,473 150 35,505 22-May-2007 1 150 298 13,685 0 0 20,091 0 0 2,473 150 35,655 22-May-2007 1 150 298 13,083 0 0 20,091 0 0																	29,066
21-May-2007 21-May-2007 1 150 298 11,008 400 793 19,056 0 0 2,473 550 32,531 22-May-2007 22-May-2007 1 150 298 11,603 175 347 19,943 0 0 2,473 325 34,015 24-May-2007 1 150 298 11,603 175 347 19,943 0 0 2,473 325 34,015 24-May-2007 1 150 298 11,901 75 149 20,091 0 0 2,473 225 34,465 25-May-2007 24-May-2007 1 150 298 12,496 0 0 20,091 0 0 2,473 150 34,765 26-May-2007 26-May-2007 1 150 298 12,496 0 0 20,091 0 0 2,473 150 34,765 26-May-2007 27-May-2007 1 150 298 12,793 0 0 20,091 0 0 2,473 150 35,066 28-May-2007 27-May-2007 1 150 298 13,388 0 0 20,091 0 0 2,473 150 35,065 29-May-2007 29-May-2007 1 150 298 13,388 0 0 20,091 0 0 2,473 150 35,055 29-May-2007 31-May-2007 1 150 298 13,886 0 0 20,091 0 0 2,473 150 35,055 29-May-2007 31-May-2007 1 150 298 13,886 0 0 20,091 15 (30) 2,443 135 36,221 31-May-2007 31-May-2007 1 50 99 14,831 0 0 20,091 55 109 2,493 105 36,655 03-Jun-2007 01-Jun-2007 1 50 99 14,831 0 0 20,091 55 109 2,493 105 36,655 03-Jun-2007 03-Jun-2007 1 50 99 14,831 0 0 20,091 45 89 2,571 95 37,044 04-Jun-2007 31-Jun-2007 31 50 30,74 20,033 0 20,091 45 89 2,571 95 37,044 04-Jun-2007 31-Jun-2007 31 50 30,74 20,033 0 20,091 45 89 2,571 95 37,044 01-Sep-2007 13 50 30,74 20,033 0 20,091 45 89 2,571 95 37,044 01-Sep-2007 13 50 30,74 20,033 0 20,091 45 89 2,571 95 37,044 01-Sep-2007 13 50 30,74 20,033 0 20,091 45 89 2,571 95 37,045 01-Sep-2007 10 50 99 24,391 00 20,091 45 89 2,571 95 37,045 01-Sep-2007 13 50 30,74 20,033 0 20,091 0 0 12,539 100 61,635 11-Sep-200]				3	92				56					30,253
22-May-2007 22-May-2007 1 150 298 11,306 275 545 19,596 0 0 2,473 325 33,074 23-May-2007 23-May-2007 1 150 298 11,601 75 347 19,943 0 0 0 2,473 325 34,015 34,0																	31,440
23-May-2007 23-May-2007 1 150 298 11,603 175 347 19,943 0 0 2,473 325 34,015 25-May-2007 24-May-2007 1 150 298 11,901 0 0 2,091 0 0 2,473 150 34,665 25-May-2007 1 150 298 12,496 0 0 20,091 0 0 2,473 150 34,665 27-May-2007 27-May-2007 1 150 298 13,091 0 0 20,091 0 0 2,473 150 35,055 28-May-2007 28-May-2007 1 150 298 13,091 0 0 20,091 0 0 2,473 150 35,055 28-May-2007 29-May-2007 1 150 298 13,086 0 20,091 0 0 2,473 150 35,655 28-May-2007 1 150 298 13,086 0 20,091 0 0 2,473 150 35,655 28-May-2007 29-May-2007 1 150 298 13,086 0 20,091 0 0 2,473 150 35,655 28-May-2007 1 150 298 13,086 0 20,091 0 0 2,473 150 35,655 28-May-2007 1 150 298 13,086 0 20,091 0 0 2,473 150 35,655 28-May-2007 1 150 298 13,086 0 20,091 0 0 2,473 150 35,655 28-May-2007 1 150 298 13,086 0 20,091 0 0 2,473 150 35,655 28-May-2007 1 150 298 13,086 0 20,091 0 0 2,473 150 35,655 28-May-2007 1 150 298 13,086 0 20,091 0 0 2,473 150 35,655 28-May-2007 1 150 298 13,088 0 0 20,091 1.55 300 2,443 135 36,221 31-May-2007 01-Jun-2007 1 50 99 14,085 0 0 20,091 45 89 2,671 10 36,455 30-Jun-2007 02-Jun-2007 1 50 99 14,085 0 0 20,091 45 89 2,671 95 37,032 30-Jun-2007 30-Jun-2007 1 50 99 14,085 0 0 20,091 45 89 2,671 95 37,032 30-Jun-2007 31-Jun-2007 1 50 399 14,085 0 0 20,091 45 89 2,671 95 37,032 30-Jun-2007 31-Jun-2007 31 50 3,074 23,017 0 0 20,091 45 89 2,671 95 37,032 30-Jun-2007 31-Jun-2007 31 50 3,074 23,017 0 0 20,091 45 89 2,671 95 37,032 30-Jun-2007 31-Jun-2007 31 50 3,074 23,017 0 0 20,091 0																	
24-May-2007																	
25-May-2007 25-May-2007 1 150 298 12,198 0 0 20,091 0 0 2,473 150 33,065 27-May-2007 27-May-2007 1 150 298 12,793 0 0 20,091 0 0 2,473 150 33,065 27-May-2007 28-May-2007 1 150 298 13,091 0 0 2,091 0 0 2,473 150 33,355 28-May-2007 29-May-2007 1 150 298 13,091 0 0 20,091 0 0 2,473 150 33,555 29-May-2007 29-May-2007 1 150 298 13,088 0 0 20,091 0 0 2,473 150 35,055 29-May-2007 29-May-2007 1 150 298 13,686 0 0 20,091 0 0 2,473 150 35,055 30-May-2007 30-May-2007 1 150 298 13,088 0 0 20,091 0 0 2,473 150 35,055 31-May-2007 31-May-2007 1 150 298 13,083 0 0 20,091 -15 30 2,443 135 36,221 31-May-2007 31-May-2007 1 50 298 13,083 0 0 20,091 -30 (60) 2,344 120 34,666 0 0 0 0 0 0 0 0 0																	
27-May-2007 27-May-2007 1 150 298 12,793 0 0 20,091 0 0 2,473 150 35,355																	34,763
28-May-2007 28-May-2007 1 150 298 13,391 0 0 0 20,091 0 0 0 2,473 150 35,655 29-May-2007 29-May-2007 1 150 298 13,388 0 0 20,091 0 0 0 2,473 150 35,955 30-May-2007 1 150 298 13,686 0 0 20,091 1-15 (30) 2,443 153 35,955 33-May-2007 1 150 298 13,983 0 0 20,091 -30 (60) 2,384 120 36,455 01-Jun-2007 01-Jun-2007 1 50 99 14,083 0 0 20,091 55 109 2,493 105 36,665 02-Jun-2007 02-Jun-2007 1 50 99 14,181 0 0 20,091 45 89 2,582 95 36,855 03-Jun-2007 04-Jun-2007 1 50 99 14,281 0 0 20,091 45 89 2,571 95 37,044 04-Jun-2007 04-Jun-2007 26 50 2,579 16,599 0 0 20,091 45 89 2,761 95 37,232 05-Jun-2007 31-Ju1-2007 31 50 3,074 20,033 0 0 20,091 45 2,767 7,848 95 47,973 01-May-2007 31-May-2007 31 50 3,074 20,033 0 0 20,091 45 2,767 7,848 95 47,973 01-May-2007 31-Sep-2007 10 50 99 24,099 0 0 20,091 45 2,767 10,615 95 53,814 10-Jun-2007 31-Sep-2007 10 50 992 24,099 0 0 20,091 45 893 11,508 95 55,814 11-Sep-2007 13-Sep-2007 17 50 1,686 26,083 0 0 20,091 0 0 12,539 100 61,688 11-Sep-2007 15-Oct-2007 2 100 397 29,058 0 0 20,091 0 0 12,539 100 61,688 11-Sep-2007 15-Oct-2007 2 100 397 29,058 0 0 20,091 0 0 12,539 150 65,854 11-Sep-2007 15-Oct-2007 1 150 298 33,223 0 0 20,091 0 0 12,539 150 65,854 11-Sep-2007 16 150 4,760 38,579 0 0 20,091 0 0 12,539 150 65,854 11-Sep-2007 16 150 4,760 38,579 0 0 20,091 0 0 12,539 150 65,854 11-Sep-2007 31-Oct-2007 1 150 298 33,223 0 0 20,091 0 0 12,539 150 65,854 11-Sep-2007 31-Sep-2007 1 150 298 33,223 0 0 20,091 0 0 12,539 150 65,854 11-Sep-2007 31-Sep		26-May-2007	i			12,496		0	0			0	0	2,473	1;	0	35,060
29-May-2007 29-May-2007 1 150 298 13,388 0 0 20,091 0 0 2,473 150 35,555 30-May-2007 1 150 298 13,686 0 0 20,091 -15 (30) 2,443 135 36,221 31-May-2007 1 150 298 13,686 0 0 20,091 -30 (60) 2,484 135 36,221 31-May-2007 1 50 99 14,083 0 0 20,091 -30 (60) 2,384 135 36,621 31-May-2007 01-Jun-2007 1 50 99 14,083 0 0 20,091 -35 109 2,493 105 36,666 20-Jun-2007 02-Jun-2007 1 50 99 14,182 0 0 20,091 45 89 2,581 95 36,855 33-Jun-2007 03-Jun-2007 1 50 99 14,181 0 0 20,091 45 89 2,571 95 37,044 30-Jun-2007 04-Jun-2007 1 50 99 14,181 0 0 20,091 45 89 2,671 95 37,232 30-Jun-2007 26 50 2,579 16,959 0 0 20,091 45 2321 5,081 95 42,131 01-Jun-2007 31-Jun-2007 31 50 3,074 23,107 0 0 20,091 45 2,767 7,848 95 47,973 01-Sep-2007 10-Sep-2007 10 50 992 24,099 0 0 20,091 45 2,767 7,848 95 53,814 01-Sep-2007 13-Sep-2007 13 50 3,074 23,107 0 0 20,091 45 2,767 7,848 95 53,814 01-Sep-2007 13-Sep-2007 13 50 3,074 23,107 0 0 20,091 45 2,767 7,848 95 53,814 01-Sep-2007 13-Sep-2007 13 50 28 24,397 0 20,091 26 877 12,539 100 61,292 14-Sep-2007 13-Sep-2007 13 100 2,579 28,661 0 0 20,091 0 0 12,539 100 61,292 14-Sep-2007 28-Oct-2007 2 100 397 29,058 0 0 20,091 0 0 12,539 100 61,585 29-Oct-2007 28-Oct-2007 1 150 298 33,213 0 0 20,091 0 0 12,539 150 65,555 29-Oct-2007 31-Oct-2007 1 150 298 33,818 0 0 20,091 0 0 12,539 150 65,555 100 12,509 150 12,509 150 12,509 150 12,509 150 12,509 150 12,509 150 12,509 150 12,509 150 12,509 150 12,509 150 12,509 150 12,509 150 12,509 150 12,509 150 12,509 150 12,509							├										35,358
30-May-2007 30-May-2007 1 150 298 13,686 0 0 20,091 -15 (30) 2,443 135 36,221 31-May-2007 31-May-2007 1 50 298 13,983 0 0 20,091 -30 (60) 2,384 120 36,655 03-Jun-2007 02-Jun-2007 1 50 99 14,182 0 0 20,091 45 89 2,582 95 36,855 03-Jun-2007 04-Jun-2007 1 50 99 14,281 0 0 20,091 45 89 2,582 95 36,855 03-Jun-2007 04-Jun-2007 1 50 99 14,281 0 0 20,091 45 89 2,571 95 37,044 04-Jun-2007 04-Jun-2007 1 50 99 14,281 0 0 20,091 45 89 2,671 95 37,044 04-Jun-2007 04-Jun-2007 26 50 2,579 16,599 0 0 20,091 45 89 2,671 95 37,044 04-Jun-2007 31-Jun-2007 31 50 3,074 20,033 0 0 20,091 45 2,767 7,848 95 47,973 01-Aug-2007 31-Jun-2007 31 50 3,074 23,107 0 0 20,091 45 2,767 7,848 95 47,973 01-Aug-2007 13-Sep-2007 10 50 992 24,099 0 0 20,091 45 2,767 7,848 95 55,698 11-Sep-2007 13-Sep-2007 3 50 298 24,397 0 0 20,091 26 155 11,662 76 56,151 14-Sep-2007 13-Sep-2007 13 50 3,723 3,333 0 0 20,091 26 877 12,539 76 58,713 01-oct-2007 13-oct-2007 2 100 397 29,088 0 0 20,091 0 0 12,539 100 61,688 29-oct-2007 28-oct-2007 1 150 298 33,233 0 0 20,091 0 0 12,539 150 65,556 29-oct-2007 28-oct-2007 1 150 298 33,818 0 0 20,091 0 0 12,539 150 65,556 29-oct-2007 31 150 298 33,818 0 0 20,091 0 0 12,539 150 65,456 01-Jun-2008 31-Jun-2008 31 150 9,223 61,190 0 0 20,091 0 0 12,539 150 63,459 01-Jun-2008 31-Jun-2008 31 150 9,223 61,190 0 0 20,091 0 0 12,539 150 03,821 01-Jun-2008 31-Jun-2008 31 150 9,223 61,190 0 0 20,091 0 0 12,539 150 03,821 01-Jun-2008 31-Jun-2008 31 150 9,223 61,190 0 0 20,091 0 0 0 12,539							ļ <u> </u>										
31-May-2007 31-May-2007 1 150 298 13,983 0 0 20,091 30 660) 2,384 120 36,455 01-Jun-2007 01-Jun-2007 1 50 99 14,083 0 0 20,091 45 89 2,581 55 36,655 30-Jun-2007 1 50 99 14,181 0 0 20,091 45 89 2,581 59 36,855 30-Jun-2007 30-Jun-2007 1 50 99 14,181 0 0 20,091 45 89 2,671 95 37,044 30-Jun-2007 30-Jun-2007 1 50 99 14,380 0 0 20,091 45 89 2,671 95 37,044 30-Jun-2007 30-Jun-2007 26 50 2,579 16,959 0 0 20,091 45 2,767 7,848 95 44,193 30-Jun-2007 31-Jun-2007 31 50 3,074 20,333 0 0 20,091 45 2,767 7,848 95 44,797 30-Jun-2007 31-Jun-2007 31 50 3,074 23,107 0 0 20,091 45 2,767 10,615 95 53,814 30-Jun-2007 30-Jun-2007 31 50 3,074 23,107 0 0 20,091 45 2,767 10,615 95 53,814 30-Jun-2007 30-Jun-2007 31 50 3,074 23,107 0 0 20,091 45 2,767 10,615 95 53,814 30-Jun-2007 30-Jun-2007 31 50 3,074 23,107 0 0 20,091 45 2,767 10,615 95 53,814 30-Jun-2007 31-Jun-2007 31 50 3,074 23,107 0 0 20,091 45 2,767 10,615 95 53,814 30-Jun-2007 3							 		-								
O1-Jun-2007 O1-Jun-2008 O1-Jun-2007 O1-Jun-2008 O1-Jun-2008 O1-Jun-2008			i				 										36,459
03-Jun-2007 03-Jun-2007 1 50 99 14,281 0 0 20,091 45 89 2,671 95 37,044 04-Jun-2007 30-Jun-2007 1 50 99 14,380 0 0 20,091 45 89 2,671 95 37,044 01-Jun-2007 30-Jun-2007 26 50 2,579 16,959 0 0 20,091 45 2,321 5,081 95 42,131 01-Jun-2007 31-Jun-2007 31 50 3,074 20,033 0 0 20,091 45 2,767 7,848 95 47,972 01-Aug-2007 31-Aug-2007 31 50 3,074 23,107 0 0 20,091 45 2,767 7,848 95 47,972 01-Aug-2007 31-Aug-2007 31 50 3,074 23,107 0 0 20,091 45 2,767 10,615 95 53,814 01-Sep-2007 10-Sep-2007 10 50 992 24,099 0 0 20,091 45 2,767 10,615 95 53,814 01-Sep-2007 33-Sep-2007 35 50 298 24,397 0 0 20,091 26 155 11,606 76 56,151 14-Sep-2007 33-Sep-2007 17 50 1,686 26,083 0 0 20,091 26 877 12,539 76 58,713 01-oct-2007 35-oct-2007 13 100 2,579 28,661 0 0 20,091 0 0 12,539 100 61,282 14-oct-2007 25-oct-2007 2 100 3,73 3,233 0 0 20,091 0 0 12,539 150 65,556 29-oct-2007 29-oct-2007 1 150 298 33,223 0 0 20,091 0 0 12,539 150 65,556 29-oct-2007 31-oct-2007 1 150 298 33,223 0 0 20,091 0 0 12,539 150 65,556 29-oct-2007 31-oct-2007 1 150 298 33,223 0 0 20,091 0 0 12,539 150 66,151 31-oct-2007 16 150 4,760 38,579 0 0 20,091 0 0 12,539 150 66,151 31-oct-2007 14 150 4,760 38,579 0 0 20,091 0 0 12,539 150 65,154 10-2007 31-oct-2007 31-oct-2007 31 150 2,923 51,967 0 0 20,091 0 0 12,539 150 33,821 01-Jan-2008 31-Jan-2008 31-Jan-20	01-Jun-2007		1		99			0				55					36,667
04-Jun-2007 04-Jun-2007 1 50 99 14,380 0 0 20,091 45 89 2,761 95 37,232 05-Jun-2007 30-Jun-2007 26 50 2,579 16,959 0 0 20,091 45 2,321 5,081 95 42,131 01-Jun-2007 31-Jun-2007 31 50 3,074 20,033 0 0 20,091 45 2,767 7,848 95 47,973 01-Jun-2007 31-Jun-2007 31 50 3,074 20,033 0 0 20,091 45 2,767 7,848 95 47,973 01-Jun-2007 10 50 992 24,099 0 0 20,091 45 2,767 10,615 95 53,814 01-Sep-2007 10-Sep-2007 10 50 992 24,099 0 0 20,091 45 893 11,508 95 55,698 11-Sep-2007 33-Sep-2007 37 50 1,686 26,083 0 0 20,091 26 155 11,662 76 56,151 14-Sep-2007 13-Sep-2007 13 100 2,579 28,661 0 0 20,091 0 0 12,539 100 61,293 14-Oct-2007 13-Oct-2007 13 100 2,579 28,661 0 0 20,091 0 0 12,539 100 61,688 16-Oct-2007 26-Oct-2007 27 100 397 29,058 0 0 20,091 0 0 12,539 150 64,961 27-Oct-2007 29-Oct-2007 29-Oct-2007 1 150 298 33,232 0 0 20,091 0 0 12,539 150 65,854 30-Oct-2007 31-Oct-2007 1 150 298 33,818 0 0 20,091 0 0 12,539 150 66,449 01-Nov-2007 16 150 4,760 38,579 0 0 20,091 0 0 12,539 150 66,449 01-Nov-2007 31-Dec-2007 31 150 9,223 51,967 0 0 20,091 0 0 12,539 150 75,374 01-Dec-2007 31-Dec-2007 31 150 9,223 51,967 0 0 20,091 0 0 12,539 150 75,374 01-Dec-2007 31-Jun-2008 31-Jun-2008 31 150 9,223 51,967 0 0 20,091 0 0 12,539 150 93,821 01-Jun-2008 31-Jun-2008 31-Jun																	36,855
05-Jun-2007 30-Jun-2007 26 50 2,579 16,959 0 0 20,091 45 2,321 5,081 95 42,131 01-Jun-2007 31-Jun-2007 31 50 3,074 20,033 0 0 20,091 45 2,767 7,848 95 47,973 01-sep-2007 10 50 992 24,099 0 0 20,091 45 2,767 10,615 95 53,814 01-sep-2007 10-sep-2007 10 50 992 24,099 0 0 20,091 45 8,93 11,508 95 55,698 11-sep-2007 13-sep-2007 3 50 298 24,397 0 0 20,091 26 155 11,662 76 56,151 14-sep-2007 30-sep-2007 17 50 1,686 26,083 0 0 20,091 26 877 12,539 76 58,713 01-cet-2007 13-oct-2007 13 100 2,579 28,661 0 0 20,091 0 0 12,539 100 61,298 16-oct-2007 15-oct-2007 2 100 397 29,088 0 0 20,091 0 0 0 12,539 100 61,688 16-oct-2007 28-oct-2007 2 150 397 39,333 0 0 20,091 0 0 12,539 150 64,961 27-oct-2007 29-oct-2007 29-oct-2007 1 150 298 33,232 0 0 20,091 0 0 12,539 150 65,556 29-oct-2007 31-oct-2007 1 150 298 33,232 0 0 20,091 0 0 12,539 150 66,495 13-oct-2007 31-oct-2007 14 150 298 33,818 0 0 20,091 0 0 12,539 150 66,495 13-oct-2007 31-oct-2007 14 150 4,66 38,579 0 0 20,091 0 0 12,539 150 66,495 13-oct-2007 31-oct-2007 31 150 9,223 51,967 0 0 20,091 0 0 12,539 150 71,259 17-oct-2007 31-oct-2007 31 150 9,223 51,967 0 0 20,091 0 0 12,539 150 75,374 150 150 298 33,818 0 0 20,091 0 0 12,539 150 66,495 13-oct-2007 31-oct-2007 31 150 9,223 51,967 0 0 20,091 0 0 12,539 150 75,374 150 1) 		!				 										37,044
01-Jul-2007 31-Jul-2007 31 50 3.074 20.033 0 0 0 20.091 45 2.767 7.848 95 47.973			76				 								_	_	
01-Aug-2007 31-Aug-2007 31 50 3,074 23,107 0 0 20,091 45 2,767 10,615 95 53,814 10-Sep-2007 10-Sep-2007 10 50 992 24,099 0 0 20,091 45 893 11,508 95 55,698 12-Sep-2007 13-Sep-2007 13 50 298 24,397 0 0 20,091 26 155 11,662 76 56,151 14-Sep-2007 30-Sep-2007 17 50 1,686 26,083 0 0 20,091 26 877 12,539 76 58,713 14-Sep-2007 13-Oct-2007 13 100 2,579 28,661 0 0 20,091 0 0 12,539 100 61,292 14-Oct-2007 15-Oct-2007 2 100 397 29,058 0 0 20,091 0 0 12,539 100 61,292 14-Oct-2007 28-Oct-2007 2 150 595 33,233 0 0 20,091 0 0 12,539 150 64,961 16-Oct-2007 29-Oct-2007 2 150 595 33,223 0 0 20,091 0 0 12,539 150 65,556 30-Oct-2007 29-Oct-2007 1 150 298 33,233 0 0 20,091 0 0 12,539 150 66,151 31-Oct-2007 31-Oct-2007 1 150 298 33,818 0 0 20,091 0 0 12,539 150 66,449 01-Nov-2007 31-Oct-2007 14 150 4,165 42,744 0 0 20,091 0 0 12,539 150 73,374 01-Dec-2007 31-Dec-2007 31 150 9,223 51,967 0 0 20,091 0 0 12,539 150 73,374 01-Dec-2007 31-Dec-2007 31 150 9,223 51,967 0 0 20,091 0 0 12,539 150 73,374 01-Dec-2007 31-Dec-2007 31 150 9,223 51,967 0 0 20,091 0 0 12,539 150 73,374 01-Dec-2007 31-Dec-2007 31 150 9,223 51,967 0 0 20,091 0 0 12,539 150 73,374 01-Dec-2007 31 31-Dec-2007 31 31-Dec-																	47,973
01-Sep-2007 10-Sep-2007 10 50 992 24,099 0 0 20,091 45 893 11,508 95 55,698 11-Sep-2007 13-Sep-2007 3 50 298 24,397 0 0 20,091 26 155 11,662 76 55,698 14-Sep-2007 30-Sep-2007 17 50 1,686 26,083 0 0 20,091 26 877 12,539 76 58,713 01-oct-2007 13-Oct-2007 2 100 397 29,058 0 0 20,091 0 0 12,539 100 61,292 14-Oct-2007 15-Oct-2007 2 100 397 29,058 0 0 20,091 0 0 12,539 100 61,292 16-Oct-2007 26-Oct-2007 1 150 3273 32,231 0 0 20,091 0 0 12,539 150 64,961 29-Oct-2007																	53,814
14-Sep-2007 30-Sep-2007 17 50 1,686 26,083 0 0 20,091 26 877 12,539 76 58,713 01-oct-2007 13-oct-2007 13 100 2,579 28,661 0 0 20,091 0 0 12,539 100 61,289 14-oct-2007 15-oct-2007 2 100 397 29,088 0 0 20,091 0 0 12,539 100 61,688 16-oct-2007 26-oct-2007 11 150 3,273 32,331 0 0 20,091 0 0 12,539 150 64,961 27-oct-2007 28-oct-2007 2 150 595 32,926 0 0 20,091 0 0 12,539 150 65,556 29-oct-2007 29-oct-2007 1 150 298 33,232 0 0 20,091 0 0 12,539 150 65,556 29-oct-2007 30-oct-2007 1 150 298 33,831 0 0 20,091 0 0 12,539 150 66,151 31-oct-2007 31-oct-2007 1 150 298 33,818 0 0 20,091 0 0 12,539 150 66,445 01-Nov-2007 16-Nov-2007 16 150 4,760 38,579 0 0 20,091 0 0 12,539 150 71,209 17-Nov-2007 31-oct-2007 31-oct-																	55,698
01-oct-2007 13-oct-2007 13 100 2,579 28,661 0 0 20,091 0 0 12,539 100 61,292 14-oct-2007 15-oct-2007 2 100 397 29,088 0 0 20,091 0 0 12,539 100 61,292 16-oct-2007 26-oct-2007 11 150 327 32,331 0 0 20,091 0 0 12,539 150 64,961 27-oct-2007 28-oct-2007 2 150 595 32,926 0 0 20,091 0 0 12,539 150 65,556 29-oct-2007 28-oct-2007 1 150 298 33,223 0 0 20,091 0 0 12,539 150 65,556 30-oct-2007 30-oct-2007 1 150 298 33,812 0 0 20,091 0 0 12,539 150 66,151 31-oct-2007 31-oct-2007																	56,151
14-oct-2007 15-oct-2007 2 100 397 29,058 0 0 20,091 0 0 12,339 100 61,688 16-oct-2007 26-oct-2007 11 150 3,273 32,331 0 0 20,091 0 0 12,539 150 64,961 29-oct-2007 28-oct-2007 2 150 595 33,223 0 0 20,091 0 0 12,539 150 65,556 30-oct-2007 29-oct-2007 1 150 298 33,223 0 0 20,091 0 0 12,539 150 65,856 30-oct-2007 3-oct-2007 1 150 298 33,812 0 0 20,091 0 0 12,539 150 66,151 31-oct-2007 31-oct-2007 1 150 298 33,818 0 0 20,091 0 0 12,539 150 66,151 31-oct-2007 16 <td></td> <td></td> <td></td> <td></td> <td></td> <td></td> <td> </td> <td></td> <td></td> <td></td> <td></td> <td></td> <td></td> <td></td> <td></td> <td></td> <td>58,713</td>																	58,713
16-oct-2007 26-oct-2007 11 150 3,273 32,331 0 0 0 20,091 0 0 12,539 150 64,961																-	
27-oct-2007 28-oct-2007 2 150 595 32,926 0 0 20,091 0 0 12,539 150 65,556 29-oct-2007 29-oct-2007 1 150 298 33,223 0 0 20,091 0 0 12,539 150 65,856 30-oct-2007 30-oct-2007 1 150 298 33,818 0 0 20,091 0 0 12,539 150 66,151 31-oct-2007 31-oct-2007 1 150 298 33,818 0 0 20,091 0 0 12,539 150 66,145 66,445 66,445 67,000																	64,961
29-oct-2007 29-oct-2007 1 150 298 33,223 0 0 20,091 0 0 12,539 150 65,854																	65,556
31-oct-2007 31-oct-2007 1 150 298 33,818 0 0 20,091 0 0 12,539 150 66,449 150 150 4,760 38,579 0 0 20,091 0 0 12,539 150 71,200 17-Nov-2007 30-Nov-2007 14 150 4,165 42,746 0 0 20,091 0 0 12,539 150 72,374 150 1														12,539			65,854
01-Nov-2007 16-Nov-2007 16 150 4,760 38,579 0 0 20,091 0 0 12,539 150 71,209 17-Nov-2007 30-Nov-2007 14 150 4,165 42,744 0 0 20,091 0 0 12,539 150 75,374 01-Dec-2007 31-Dec-2007 31 150 9,223 51,967 0 0 20,091 0 0 12,539 150 84,598 01-Jan-2008 31-Jan-2008 31 150 9,223 61,190 0 0 20,091 0 0 12,539 150 93,821																	66,151
17-Nov-2007 30-Nov-2007 14 150 4,165 42,744 0 0 20,091 0 0 12,539 150 75,374 01-Dec-2007 31-Dec-2007 31 150 9,223 51,967 0 0 20,091 0 0 12,539 150 84,598 01-Jan-2008 31-Jan-2008 31 150 9,223 61,190 0 0 20,091 0 0 12,539 150 93,821							·	_									66,449
01-Dec-2007 31-Dec-2007 31 150 9,223 51,967 0 0 20,091 0 0 12,539 150 84,598 01-Jan-2008 31-Jan-2008 31 150 9,223 61,190 0 0 20,091 0 0 12,539 150 93,821							-	_								_	
01-Jan-2008 31-Jan-2008 31 150 9,223 61,190 0 0 20,091 0 0 12,539 150 93,821						-	-										
							<u> </u>										93,821
	01-Feb-2008	29-Feb-2008	29	150												-	102,449
																	111,672
01-Apr-2008						83,207	L	0	0	20,091		0	0	12,539	15	0	115,837

No. of days

366 (April 15 through April 14)

July 31, 1996 FERC Order Flow Interpolated as 115,836 AF fish flow year requirement.

¹ cfs day = 1.983471 acre-feet (af)

Notes: 1. Based on 60-20-20 Index is 1,957,604

2. The pulse flows are a target that represents a daily average.



December 6, 2007

Tim Heyne California Dept. of Fish and Game P.O. Box 10 La Grange, CA 95329

Bruce Oppenheim National Marine Fisheries Service 650 Capitol Mall, Suite 8-300 Sacramento, CA 95814-4708 Deborah Giglio U.S. Fish and Wildlife Service 2800 Cottage Way, W-2605 Sacramento, CA 95825

RE: Project 2299 - Water Year Classification Index, Article 38 45-Day Period, and Fall Pulse Flow

Dear Fishery Agency representatives:

The 1996 FERC Order, Amended Article 37, contained a Water Year Classification Index for determining the volume of scheduled stream flows for each fish flow year. The classifications were based on the San Joaquin Basin 60-20-20 Indices for water years 1906-1995. The order stated, "60-20-20 index numbers used each year shall be updated to incorporate subsequent water years pursuant to standard Water Resources Department procedures so as to maintain approximately the same frequency distribution of water year types." The index is now updated to incorporate water years through 2007 (Table 1). While the frequency distribution remains the same, some index numbers may change slightly with each annual update to maintain the frequency distribution.

The Article 38 '45-Day Period' in fall 2007 began October 17 and ended November 30, as has been the standard practice for many years since being established by the California Department of Fish and Game as the default period. In accordance with Article 38, reduction in river height between the end of the 45-day period and March 31 shall not exceed four inches (0.33 feet) below the average height established during the 45-day period (as measured at Old La Grange Bridge). Using provisional daily flow data from the USGS gage at La Grange, the calculated average flow was 170.6 cfs for the 2007 45-day period, which corresponds to a river height of 169.60 feet at the Old La Grange Bridge based on the USGS 1996 rating table. A gage elevation of 169.27 feet is 4 inches below that average and corresponds to 76.7 cfs as shown on Table 2. The current minimum flow requirement exceeds 76.7 cfs through March 31 as the present schedule is 150 cfs through April 14, so there is no effect on minimum flow requirements resulting from Article 38.



There is no fall pulse flow allocation required in the current 2007-2008 fish flow year type (Median Critical) per Amended Article 37. There was also none requested by the fishery agencies following our last flow schedule letter of September 11, 2007.

If you have any questions, please contact Wes Monier at 209-883-8321.

Sincerely,

Robert Nees

Assistant General Manager

Water Resources and Regulatory Affairs Administration

C:

Larry Weis - TID

Allen Short - MID

FERC Secretary

TABLE 1
DETERMINATION OF WATTER YEAR CLASSIFICATION THRESHOLDS
Weier Year Classification

							602020 IN	DEX (x 1000)									
Water Year Classification	Cumul	Cumulative Occurrence	rrance	Settlement	Agreement	1956	1997	1998	1990	2000	2001	2002	2002	2007	2000	9000	1000
Critical Water Year and Below	%U C		767 8	٧	1500	1 4.74	***	707	017	3 (5 5	4007	2007		2000	2002	2002
A CONTRACT OF THE CONTRACT OF				,	2	- Y	- ·	1,494	5,4,0	0/4.	D/#/	1,4/13	1,476	1,476	1,476	1.476	1,476
Wedlall Childs Water Tear	5,4%	Y	16.4%	II	1500	1,441	1,441	1,441	1,476	1.476	1.476	1.476	1.476	1 476	1 47E	1 476	1 478
Intermediate Critical Dry Water Year	14.4%	Ÿ	20.5%	H X	2000	1.956	486	1 964	1 084	1 96.4	1 05.4	1084	2000	000		0 0	
Median Dry	20.5%	ų	31.3%	Y.	2200	2 150	2.159	2,53	60,00	50.0	1,469	1,000	7,007	7,002	4,002	2,002	503.
Infermediate Dov-Balow Mormet	700 00	,	70 00		2000	1	3	3 9	3 !	7, 100	5,100	7.70	7,10/	/21.7	2,187	2,18/	2,183
	20.0	!	02.670	ij	70.57	7.40)	7.447	7.447	2.442	2,442	2,442	2,441	2,441	2,403	2.447	2441	2.403
Wedian Below Normal	40.4%	Y	50.7%	n A	2700	2,698	2,720	2.720	2.720	2.763	2.720	2 720	2 720	2 609	2 720	2 7.20	0010
Intermediate Below Normal-Above Normal	50.7%	ų	66.2%	H	3100	3,139	3 139	3 183	3 183	3 225	3 183	2 183	3,130	2 130	7 7 90	0,770	200
Median Above Normal	86.2%	Y	71.3%	H	3100	3.689	3,689	3 740	3.740	3,689	3,000	3 8 80	3 6 6	000	0000	000) () ()
Intermediate Above Normal-Wet	71.3%	y,	86.7%	н	3100	3,898	3.903	4 028	4 028	3 903	3.003	50,5	808	2,000	600'6	8000	2002
Median Wet/Maximum	85.7%	Y	100.0%	'n	3100	4,593	4,593	4,653	4.653	4 653	4.653	4.653	50.7	2000	4 863	4,020	300
												2	200)		2	2

* Maximum index value for fish flow year is not to go above value shown in this row ** The index in the Settlement Agreement was based on Water Years 1905-1995

TURLOCK IRRIGATION DISTRICT

October 17 - November 30, 2007 Average Flow

Tuolumne River Below La Grange Dam Near La Grange

ACTUAL FLOWS (Provisional USGS Numbers)

DATE	FLOW CFS		DATE	FLOW CFS
17-Oct	170		08-Nov	168
18-Oct	165		09-Nov	169
19-Oct	166		10-Nov	168
20-Oct	167		11-Nov	166
21-Oct	168		12-Nov	164
22-Oct	171		13-Nov	168
23-Oct	175		14-Nov	174
24-Oct	176		15-Nov	174
25-Oct	175		16-Nov	173
26-Oct	177		17-Nov	173
27-Oct	176		18-Nov	171
28-Oct	175		19-Nov	172
29-Oct	173		20-Nov	173
30-Oct	168		21-Nov	172
31-Oct	168		22-Nov	172
01-Nov	169		23-Nov	172
02-Nov	169		24-Nov	169
03-Nov	172		25-Nov	169
04-Nov	170		26-Nov	169
05-Nov	170		27-Nov	169
06-Nov	170		28-Nov	175
07-Nov	170		29-Nov	169
			30-Nov	168
		TO	OTAL RELEASE=	7,677
45 day average	NAME	170.6 cfs =	169.60 ft elevation *	

15 day average = 170.6 cfs = 169.60 ft elevation *

Less 4 inches -0.33

76.7 CFS =

From U.S.G.S. table 22; for old La Grange Bridge (station not in use)

Minimum Flow =

169.27 ft elevation *



Attachment -B-

<u>2007 Tuolumne River</u> <u>Technical Advisory Committee Materials:</u>

- List of 2007 TRTAC Activities/Materials
- March Meeting
- June Meeting
- September Meeting
- December Meeting

2007 TRTAC Activities & Materials

(underlined items are designated for inclusion in the FERC Report)

[For filings with FERC in their e-library, go to http://elibrary.ferc.gov/idmws/search/fercgensearch.asp indicate date range of interest, enter P-2299 as Docket Number, and submit]

Activities/Materials 01Jan-08Mar2007

- * 11Jan: TID letter on fall flows and Water Year classification
- * 18Jan, 01Feb, 15Feb, 01Mar: Seine summaries (Kirihara)
- * 02Feb: Draft study plan proposal requested by FERC
- * 02Mar: <u>Draft meeting agenda and current materials list</u> (Ford)
- * 05Mar: Conservation Groups' Comments on Districts' Draft Fisheries Study Plan
- * Other postings to TRTAC website http://tuolumnerivertac.com/
 - Dec2006 TRTAC meeting summary
 - Final 2006 TRTAC materials list
 - 2006 screw trap data report
 - Aug2006-Feb2007 thermograph summary
 - 12Jan-18Feb2007 Waterford screw trap summary

Select FERC filings available from FERC online e-library (listed by doc. date):

- 14Feb: The Tuolumne River Preservation Trust et al provides comments regarding Modesto & Turlock Irrigation District's preparation of a Study Plan and schedule for additional monitoring under Article 58 of the license under P-2299
- 22Feb: Modesto Irrigation District et al inform Natural Heritage Institute that they will be discussing the proposed fisheries plan during the 3/8/07 regular meeting of the Tuolumne River Technical Advisory Committee under P-2299.
- 07Mar: US Fish & Wildlife Service submits comments in response to the Modesto and Turlock Irrigation District's Draft Fisheries Study Plan under P-2299.

Activities/Materials 09Mar-14Jun2007

- * 07Jun: Letters from CSPA and FOT in response to DFG letter of 23May to FERC
- * 08Jun: Draft meeting agenda (Ford)
- * 12Jun: Notice of Boucher's relocation to Oregon (Boucher)
- * Other postings to TRTAC website http://tuolumnerivertac.com/
 - Mar2007 TRTAC meeting summary
 - Update of material list
 - 2007 flow schedule letters of 18Apr and 31May
 - 2007 periodic San Joaquin basin (and Tuolumne) monitoring updates
 - 2006 VAMP report and 2007 VAMP operation information

- 2006 Annual Report and technical reports

Select FERC filings available from FERC online e-library (listed by doc. date):

• 20Mar: Modesto Irrigation District's Article 58 Tuolumne River Fisheries Study Plan (3-20-07) and responses to comments received on February 2, 2007 Draft under P-2299.

- 27Mar: Modesto Irrigation District & Turlock Irrigation District's CD containing its 2006 Lower Tuolumne River Annual Report under P-2299.
- 04Apr: City and County of San Francisco's Comments on Modesto and Turlock Irrigation Districts' Tuolumne River Fisheries Study Plan City under P-2299.
- 18Apr: Turlock Irrigation District, CA submits the Tuolumne River Flow Schedule for the April 15 May 31 period, utilizing 22,564 AF in spring pulse flow due to the overall dry trend under P-2299.
- 23May: California Department of Fish and Game's re-iterate and clarifies various comments provided to FERC since 7/25/05 re the 20 year fishery monitoring program stipulated in Articles 57 and 58 of the New Don Pedro Proj-2299.
- 30May: Letter requesting Turlock Irrigation District et al to advise FERC within 30 days of a modification to the flow determination process has occurred, and if so, when the change has occurred re Don Pedro Proj-2299.

Activities/Materials 15Jun-13Sep2007

Postings to TRTAC website http://tuolumnerivertac.com/

- Meetings
 - June 2007 TRTAC meeting summary and handouts
 - September 2007 TRTAC meeting agenda and material list
- Correspondence
 - Filings about flow schedules
 - Filings about study plan
 - Filings about August FERC public meeting
- Documents
 - 2007 Tuolumne Screw Trap Data Report
- Data
 - 2007 Feb-Aug thermograph data
 - 2007 Jun/Jul snorkel data
 - Final 2007 screw trap update
 - Update of basin monitoring newsletter
- Participants
 - List has been updated

Activities/Materials 14Sep-13Dec2007

Postings to TRTAC website http://tuolumnerivertac.com/

- Meetings
 - September 2007 TRTAC meeting summary and handouts
 - December 2007 TRTAC meeting agenda, restoration update, and material list
- Correspondence
 - Filings about flow schedules
 - Filings about monitoring study plan
- Documents
 - Draft 2007 Seine and Snorkel Report
- Data/Monitoring
 - Sep2007 snorkel data
 - Updates of basin monitoring newsletter

TUOLUMNE RIVER TECHNICAL ADVISORY COMMITTEE

DON PEDRO PROJECT - FERC LICENSE 2299

MODESTO IRRIGATION DISTRICT
TURLOCK IRRIGATION DISTRICT
CITY & COUNTY OF SAN FRANCISCO
CALIFORNIA DEPARTMENT OF FISH & GAME
U. S. FISH & WILDLIFE SERVICE



333 East Canal Drive Turlock, CA 95381-0949 Phone: (209) 883-8275 Fax: (209) 656-2180 Email: tjford@tid.org

TECHNICAL ADVISORY COMMITTEE MEETING

08 March 2007 9:30 AM Turlock Irrigation District, Lunch Room (2nd floor)

DRAFT AGENDA

- 1. Introduction Comments on draft agenda and prior meeting summary
- 2. Items since Dec2006 meeting
 - A. Review material list
 - B. Status of TRTAC monitoring grant approved for funding in 2005
- 3. General Update
 - A. Data and report status, including Annual Report to FERC
 - B. Agency and NGO updates
 - C. Monitoring update Spawning run, ongoing and planned 2007 activities
 - D. Restoration status
- 4. River operations and forecasts FERC/VAMP schedules
- 5. Review of 2007 FERC Study Plan Proposal
- 6. Additional items
- 7. Next meeting and topics:
 - 14 June at TID

TUOLUMNE RIVER TECHNICAL ADVISORY COMMITTEE

Don Pedro Project - FERC License 2299

MODESTO IRRIGATION DISTRICT
TURLOCK IRRIGATION DISTRICT
CITY & COUNTY OF SAN FRANCISCO
CALIFORNIA DEPARTMENT OF FISH & GAME
U. S. FISH & WILDLIFE SERVICE



333 East Canal Drive Turlock, CA 95381-0949 Phone: (209) 883-8275 Fax: (209) 656-2180 Email: tjford@tid.org

TECHNICAL ADVISORY COMMITTEE MEETING

08 March 2007 9:30 AM Turlock Irrigation District, Lunch Room (2nd floor)

Draft Summary

- 1. Introduction
 - A. Comments on draft agenda and prior meeting summary none
- 2. Items since Dec2006 meeting
 - A. Comments on material list the listed items were reviewed
 - B. Status of 2005 TRTAC monitoring grant DFG had no new information
- 3. Updates
 - A. Status of data/reports, including annual report
 - Ford provided draft annual report listing; 2006 report from DFG will be out soon; CWT update will update all tributary survival results and add first summary of SJR reaches
 - B. Agency and NGO updates
 - FOT see Boucher items in D below
 - DFG see items in C below
 - FWS had no update Kim Webb is Acting Project Leader and available by email
 - C. Monitoring update
 - DFG reported estimate of 625 salmon in fall run lower than in Stanislaus and Merced runs
 - Ford provided handouts on salmon catch and size from the Waterford RST and the seining
 - DFG has no plans to conduct lower RST operation this year

D. Restoration update

- Handout of updated TRTAC project status from Fryer (TID) was briefly reviewed
- Boucher reported: State Parks is looking into acquiring land, incl. TR Resort; Grayson River Ranch active work is complete – monitoring report(s) will be later this year, but not in time for report to FERC; Bobcat Flat is having bird boxes installed by Lee Morris, an osprey nest platform is planned, and purchase of some of Arthur parcel is underway
- Next TR Coalition meeting is 15 March

4. River operations and forecasts – FERC/VAMP schedules

- Ford provided handout on FSA flow schedule/volumes by year type dry year at 90% exceedence forecast; volume likely to be in range of 117,000-143,000 AF
- Discussion on potential to shift water for spring pulse, but no decision some concern raised about delta pump impacts
- VAMP may begin on 22 April; barrier at Head of Old River not expected; study is planned with 1000 smolts with acoustic tags;

5. Review of 2007 FERC Study Plan Proposal

- Nees introduced subject, then Wilcox led review of plan elements
- Li inquired about Section 10 permit issues
- FWS, DFG, and NMFS not prepared to provide any additional comments; Li stated he would review proposal
- Boucher: stated that FSA did not require Districts to implement ten projects, although
 they needed to be diligent in seeking funds; other NGO comments addressed most of
 their issues; concerned about adequacy of spring flows to mirror natural patterns and no
 additional flow commitment
- Ford stated existing spring flows vary by year type; winter pulses are experimental for fry movement
- Handout comparing study elements of Districts' proposal and Agency Limiting Factors Analysis
- Nees stated Districts are reviewing existing comments as part of submittal to meet FERC timeline

6. Additional items

- TID infiltration gallery at Geer Road may become operational in 2009
- Water quality was discussed; what is status of monitoring in basin? Boucher noted several E. coli reports are being done, would like WQ info. on TRTAC website, is interested in monitoring downstream of Geer Road, and is concerned about possible impacts from feedlot near Peaslee Creek off Lake Road.

7. Next meetings and topics:

• TRTAC on 14Jun, 13Sep, 13Dec; all start at 9:30 AM at TID

FERC 2299 TRTAC Meeting 08 March 2007

<u>Name</u>	Organization
Tim Ford	TID/MID
Robert Nees	TID
Roger Masuda	TID
Debbie Leibersbach	TID
Jeanie Hinds	TID
Bill Johnston	MID
Ron Yoshiyama	CCSF
Dennis Blakeman	DFG
Rick Burmester	USFWS
Stacy Li	NMFS
Noah Hume	Stillwater Sciences
Scott Wilcox	Stillwater Sciences
Allison Boucher	FOT





Turlock Irrigation District)	
and)	Project No. 2299
Madagta Imigation Digtilat)	110jeut 110. ZZ
Modesto Irrigation District)	

2006 LOWER TUOLUMNE RIVER ANNUAL REPORT

2006 Annual Summary Report

- Introduction
- Tuolumne River Technical Advisory Committee (TRTAC)
- Program Goals and Comparative Salmon Population Goals
- Flow Schedules and Operations
- Monitoring Information
- Non-flow Measure Activities in 2006
- Anticipated Non-flow Measure Activities in 2007
- Other FERC Settlement Agreement Activities
- Program Expenses through 2006
- References

Exhibits: Spawning run estimates, Ocean catch data, and Delta salmon salvage data Attachment A: Water, Flows, Temperature, and Flow Schedule Correspondence Attachment B: 2006 Technical Advisory Committee Materials

Report 2006-1: 2005 and 2006 Spawning Survey Reports

Report 2006-2: Spawning Survey Summary Update

Report 2006-3: 2006 Seine/Snorkel Report and Summary Update

Report 2006-4: 2006 Rotary Screw Trap Report

Report 2006-5: Rotary Screw Trap Summary Update

Report 2006-6: Coded-wire Tag Summary Update

Report 2006-7: Survival to Emergence Study Report

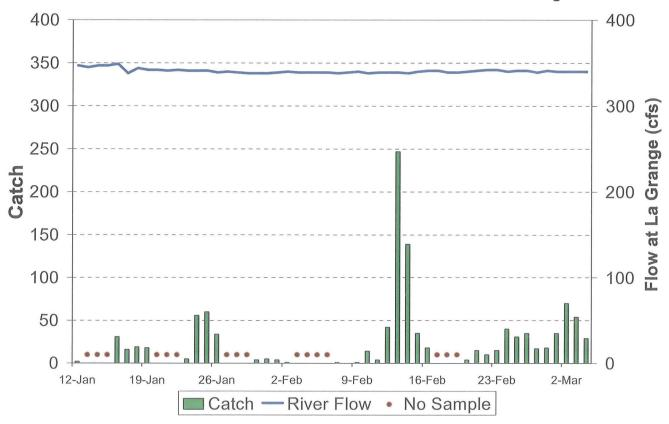
Report 2006-8: Special Run Pool 9 and 7/11 Reach: Post-Project Monitoring Synthesis Report

Report 2006-9: Lower Tuolumne River Predation Assessment Final Report

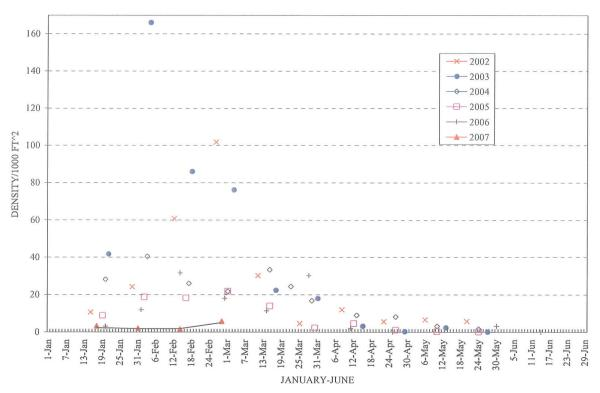
Report 2006-10: La Grange Gravel Addition Project Phase II 2000-2003 Report

Report 2006-11: La Grange Gravel Addition Project Phase II Geomorphic Monitoring Report

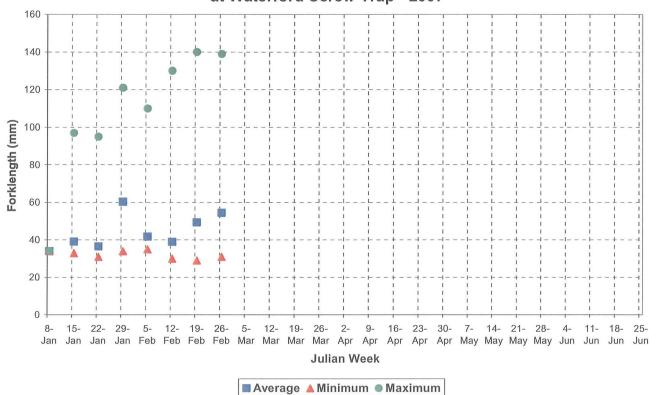
2007 Chinook Catch at Waterford and River Flow at La Grange



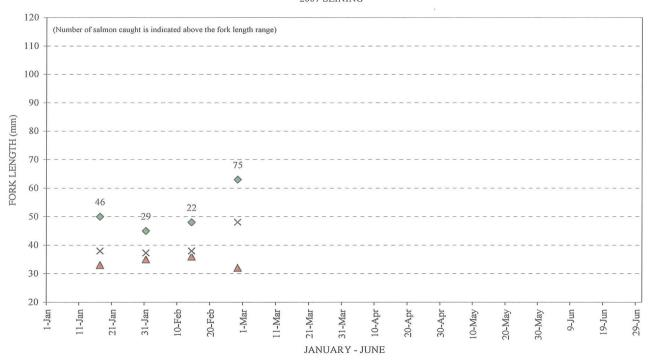
2002-2007 TUOLUMNE RIVER SEINING COMBINED FRY AND JUVENILE SALMON DENSITY INDEX



Weekly Average, Minimum and Maximum Lengths of Juvenile Chinook at Waterford Screw Trap - 2007



TUOLUMNE RIVER JUVENILE SALMON STUDY 2007 SEINING



—▲ Minimum → Maximum — X— Average

TUOLUMNE FERC SETTLEMENT AGREEMENT FLOW SCHEDULE

Schedule	Days	Crifical Belog Sologian	PROPERTY OF THE STATE OF THE ST	Median Critical		Intermediate C-D	- G1	Median Dry		Intermediate D-BN	0	Median Below Normal		Intermediate BN-AN	o.
Occurrence		6,4%		8.0%		6.1%		10.8%		9.1%		10.3%		15.5%	
Oct 1 - 15	ć.	0	cfs	00	Č.	150	cfs	150	cfs	180	cfs	200	cfs	300	cfs
		2,975	ac-f	2,975	ac-ft	4,463	ac-ft	4,463	ac-ft	5,355	ac-ft	5,950	ac-ft	8,926	ac-ft
Attraction Pulse Flow		none		900		none		none		1,676	ac-ft	1,736	a-5-	5,950	ac-ft
Oct 16 - May 31	228	25	S	150	cfs	150	cfs	150	cfs	180	cfs	175	cfs	300	cfs
		67,835	ac-ft	67,835	ac-ft	67,835	ac-ft	67,835	ac-ft ∥	81,402	ac-ft	79,140	ac-ft	135,669	ac-ft
Outmigration Pulse Flow		000	T w	20,091	\$ \frac{\alpha}{\tau}	32,619	ac-ft	37,060	ac-ft	35,920	ac-ft	60,027	ac-ft	89,882	ac-ft
June 1 - Sept 30	122	20	SP	50	Cfs	50	Ofs	75	cfs	75	Cfs	75	cfs	250	cfs
		12,099	ac-	12,099	ac-fi	12,099	ac-ff	18,149	ac-ft	18,149	ac-ft	18,149	ac-ft	60,496	ac-ft
Volume (ac-ft)	365	94,000	And a second sec	103,000	OCIOCIO DI SISTAMONINI IL COLORI ELLA COLORI IL CALI	117,016		127,507		142,502		165,002	остоя в в в в в в в в в в в в в в в в в в в	300,923	
				***************************************									macro		

3.183

2.720

2.441

2.187

2.002

1.476

Basin Index Threshold (calc. through WY2006)



CIVIL ENGINEERING DEPARTMENT M E M O R A N D U M

TO:

TRTAC

FROM:

Wilton Fryer 8 March 2007

DATE: RE:

Restoration Projects - Status Update

Project

Funding

Status

Active Projects:

MJ Ruddy

none

All the project (Federal) funds were withdrawn by AFRP and CBDA effective 30 June 06 and 31 March 06 respectively. The landowner has been informed that the project was defunded, but he still has desire to see the project built. There is a slim potential for a portion of the Warner-Deardorff Phase II Prop 204 funds being made available for reconstruction of a redesigned Ruddy reach project. See next.

Warner-Deardorff

Uncertain

The status of the \$10.8M in CBDA Prop 204 funds, originally for Phase II work, remain uncertain. The project completed a Directed Action process, without CBDA issuing a contract, while under the directions from the CBDA ERPIAM. In May 2006 the DFG representative on the ERPIAM directed that completion of the contact be stopped pending transfer of the project administration from CBDF to CDFG. It is not clear if the funds were transferred to DFG in July 06, as none of the Prop 204 funding from CBDA has been transferred to DFG administration as of 1 March 2007. The original project funds may still be available for work on the Mining Reach, if a revised directed action proposal is approved and contract is in place by May 2007. AFRP modified their Phase I funding agreement with TID to allow a revision of the designs that would allow a modification of both the MJ Ruddy Segment and Warner-Deardorff Segments to fit the available Phase II funds. The designs are scheduled for completion by 12 Mar 07 and a proposal will be prepared for submittal to CBDA-DFG.

La Grange Gravel

Full

The Infusion Project, with all the amendment changes in place, went before the CBDA-ERPIAM in November and December

2006. These current members and CBDA staff did not realize that the amendment had gone through the required public review process back in March and April 2004 and the current submittal was the culmination of all the previous CBDA staff requests since 2004. It appears the ERPIAM will allow the contract amendment to proceed before the next amendments hearing in mid May, but confirmation was not received by the time of this report. In December 06, M&T was given approval to try and complete the design, review, and permitting tasks to be in a position to bid for 2007 inchannel work. At this time, it will still be very lucky to get all permits, design review, and contracts let in time for work in July 2007. Expect the project to run in 2008 and 2009, assuming a time extension is granted.

Discussions this week with DFG indicate 4-Pumps will be proceeding with a gravel addition at riffle 3A in 2007. This is one of the sites identified for the LG Infusion Project. While following the Course Sediment Management Plan for conceptual design, the design review procedures required of 4-Pumps projects does not include the processes in the CSMP that were approved by the CalFed. While it may be possible to piggy back off the DFG – 4-Pumps permits for the TID infusion project, there needs to be much closer coordination between these two projects.

Fine Sediment

Full

The Gasburg Creek restoration construction went out for bid in August 2006 with bids received on 1 September. The bids exceeded available funding. A design & project element review has been completed and the project will again go out for bids in March 2007 with the construction to start in June 2007.

Completed Projects: (No Changes)

SRP 10

Partial

This project was split into two phases by CBDA and only design and modeling funded under Phase I. No Phase II funding for acquisition and construction has ever been identified. The Phase I work was completed in June 2006 and the project funding closed for Phase I. The landowner has been informed there is no foreseeable Phase II funding.

SRP9

Full

Construction completed, revegetation planted and maintained for two years, and final replacement planting completed in

December 2003. NOC filed March 2003.

SRP 10 Dike

Full

Construction complete. NOC filed March 2003.

7\11 Segment	Full	Construction complete with remaining revegetation planted in December 2003. 7\11 Materials NOC filed March 2003. HART NOC filed May 2004. A separate limited irrigation & maintenance agreement is in place for 2004, funded by MWD.
Design Manual	Full	Completed with Final Report submitted 26 February 2004.
Course Sediment	Full	Report was completed with modifications on methods and techniques to protect existing salmonid habitats during implementation. The CBDA Science Panel has accepted the CSMP as part of their acceptance of the LG Sediment Infusion Project.
RM 43	Full	The Project was completed in September 2005 and post project monitoring was started in time for this year's salmon run.

Agency Limiting Factor Analysis and Recommended Studies

Agency Limiting Factor Analysis and Recommended Studies	F	JOLUMNE	TUOLUMNE RIVER FISHERIES STUDY PLAN	
Agency LFA No. Chinook Salmon Studies	Corresp. Dist No. D		Ĭ.	Corresp. Agency LFA No.
1.1 Chinook Salmon escapement and redd surveys 1.2 Orolith and/or Scale Ace analysis		= ::	instream Flow Expanded analysis of existing CWT data at other recovery locations	1.4, 1.13
1.3 Rotary Screw Trap: Jan-Jun Upper and Lower Sites	1.3		Lyberinenia winer puse ilow schedile Paired Rotary Screw Trap (RST) Monitoring	. 1.3, 2.6
1.5 Smolt Tagging – Predation & other mortality factors	<u> </u>	Enter Base	Habitat Bactoration	
1.6 Juvenile Fish Histology, Physiology, and Disease Study	5	2.1	indulat Nestoration Implement Coarse Sediment Augmentation	
1.7 Predator ID study Feb-Mar (fry)	5.2		Spawning habitat utilization	
1.8 Fall Pulse Flow on Egg Viability 1 9 Pre-Spour Morelity, Suide			Egg survival studies	1.16
1.10 Intensive Redd Use Surveys	2.5	2.4	Kedd monitoring and emergence trapping Assessment of the 1995 FSA Sertion 12 program	1.10, 1.16
1.11 Pilot Delta Fry Contribution Study using Microchemical and Microstructural Methods		1		
1.12 Water Temperature Monitoring	6.1		III. Fry Survival	
1,13 Early vs. Late Smolt Survival: Reanalysis of existing CWT data	energ Service	3.1	Paired Rotary Screw Trap (RST) Monitoring	
1.14 Model relationship between flow and floodplain area inundated.			River-wide Seining Surveys	
1.15 Fall Fulse Flow Straying Study AFRP Stillwater Ongoing Juvenile Use at Restoration Sites		3.3	Synthesis of ongoing and planned spawning and emergence studies with RST data	
1.10 Egg survival to emergence studies in restoration gravels	2.3, 2.4			
1.17 Water Temperature (Modeling-Thomas) Broduction (e.g. DECOU)	6.2		1V. Steelhead Presence/Protection	
1.19 Predation stomach contents Anna June (Flectrofishing Anglin City)	7.0		Summer population estimate	2.3, 2.4, 2.5
1.20 Water Quality Contaminant Bioassay Lab Study	2.6	4, 4 7, 14	Sampling of U. mykiss for Anadromy Synthesias manife of manifest and anadias of the food	
1.21 Juvenile food source study			Transact results of past and originity studies by 2011	2.15
1.22 Entrainment studies at unscreened diversions		>	V Predator Control	
1.23 Flow Ramping Rates and Riparian Vegetation Recruitment Surveys		5 1 5	Monitoring of Completed Predator (solation Projects	,
1.24 Phase III Quantify Fry and Smolt Losses from Predation	5.2		Direct Predator Sampling	5.1
		5.3	Predator Removal	1.7, 1.12, 1.24
Steelhead Studies			Paired Rotary Screw Trap (RST) Monitoring	
2.1 Otolith and Scale Study				
2.2 Restored Site Snorkel of Videography Surveys		;	VI. River Temperature	
2.3 Electro-fishing Adult Mark-Recapture Study	4	6.1	Continue Temperature Monitoring	112 2 11
2.4 Adult Abundance—Snorkeling Survey	4.1	6.2	Synthesize results of existing and ongoing studies by 2011	117 118 212 213
2.5 Juvenile Abundance Snorkel Surveys	4.1	6.3	Delta temperature evaluation	1.17, 1.10, 2.12, 2.13
2.6 Rotary Screw Trap Sampling	1.3			
2.7 Juvenile Gill- ATPase Study		-		
2.8 IFIM Study				
2.9 Radio Telemetry/Sonic Tag Study				
2.1 Creel/Poaching Survey				
2.11 Water Temperature Monitoring	6.1			•
2.12 Water Temperature Modeling-Thermal Response (e.g. HECSQ)	6.2			
2.13 Water Temperature Modeling-Juvenile Production (e.g. SALMOD or ORCM)	6.2			
2.14 Adult Reda Survey				
Z. 13 Limiting Factors Analysis	4.3			

TUOLUMNE RIVER TECHNICAL ADVISORY COMMITTEE

Don Pedro Project - FERC License 2299

MODESTO IRRIGATION DISTRICT
TURLOCK IRRIGATION DISTRICT
CITY & COUNTY OF SAN FRANCISCO
CALIFORNIA DEPARTMENT OF FISH & GAME
U. S. FISH & WILDLIFE SERVICE



333 East Canal Drive Turlock, CA 95381-0949 Phone: (209) 883-8275 Fax: (209) 656-2180 Email: tjford@tid.org

TECHNICAL ADVISORY COMMITTEE MEETING

14 June 2007 9:30 AM Turlock Irrigation District, Lunch Room (2nd floor)

Draft Summary

- 1. Introduction
 - A. Comments on draft agenda none
- 2. Items since Mar2007 meeting
 - A. Comments on material list the listed items were reviewed; send comments on Mar meeting notes
- 3. General Updates
 - A. Data and report status; distribution of annual report
 - Ford provided 2006 annual report to several attendees
 - Hume reported invertebrate report work was presently on hold
 - Li requested copy of seine data sheets already being provided to CDFG and FWS by Districts
 - B. Agency and NGO updates
 - FOT the Bouchers are relocating to Oregon for several years but will still be involved with FOT and TRTAC
 - TRT Koepele stated Meg Gonzalez is new staff person in Modesto; she had developed 4th grade Trekking the Tuolumne curriculum for the Great Valley Museum
 - C. Monitoring update
 - Hume reported a NMFS Section 10 permit for trout monitoring had been obtained
 - TRTAC monitoring grant funding administered by CDFG has still not been released to TID
 - Ford provided handout on salmon catch from the Waterford and Grayson screw

traps for the season and noted that only about 30 salmon (all in April) were caught at Grayson; another handout showed the size of salmon caught at Waterford

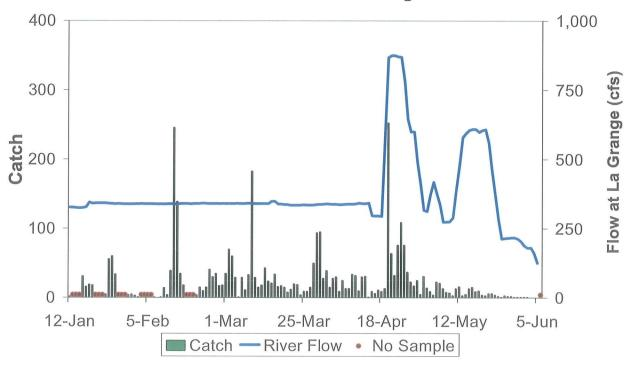
D. Restoration update

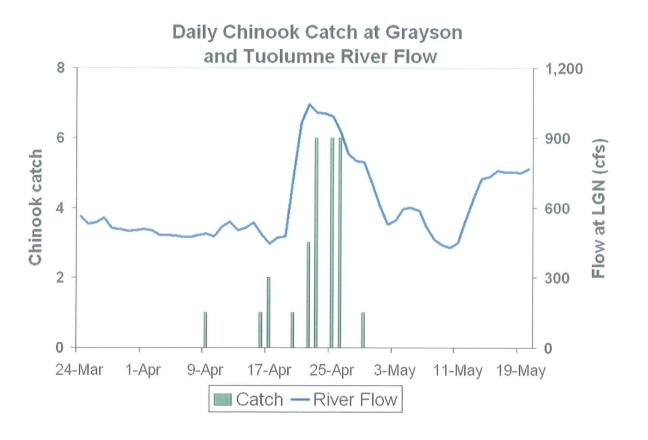
- Handout of updated TRTAC project status from Fryer (TID) was briefly reviewed:
 - i. Gasburg Project will start in about a week
 - ii. CDFG delayed approval of amendment to TRTAC gravel addition project in May so no gravel will be added this year
 - iii. CDFG requested delay of \$10.8 million contract award in 2006 for TRTAC Warner-Deardorff channel restoration project and that funding is still not awarded a redesign has been submitted to combine with the adjacent TRTAC Ruddy reach project which had already lost funding for construction
- Boucher reported:
 - i. A proposed 32 acre parcel split variance would result in a 29 acre addition to their Bobcat Flat property
 - ii. 22Jun tours will be held at Bobcat Flat and Grayson River Ranch
 - iii. Ceres has tour of new river park off Hatch Road at 2 pm on 13Jun (day of meeting)
- Koepele reported:
 - i. Big Bend tree planting was completed and smaller vegetation will be added in next two years
 - ii. Monitoring report may be available by end of year
 - iii. Stillwater Sciences poster of monitoring for CALFED meeting is available online (check with Hume)
- Discussion of stalled restoration grant for TRTAC gravel addition project being administered by CDFG and measures Districts have employed to attempt to move process forward; Boucher indicated a letter urging CDFG to provide funds may be sent; Koepele suggested TRTAC project selection be reviewed again
- 4. River operations and forecasts Flow schedule
 - Ford provided handout of current flow schedule summer schedule presently at 95 cfs and subject to change; estimated annual volume used was 117,335 AF with final volume not known until August
- 5. Additional items
 - Li stated he completed a draft of a NMFS Tech. Advisory Bulletin on the Delta that could be out in July
- 6. Next meetings and topics:
 - 13 September and 13 December, starting at 9:30 AM at TID

FERC 2299 TRTAC Meeting 14 June 2007

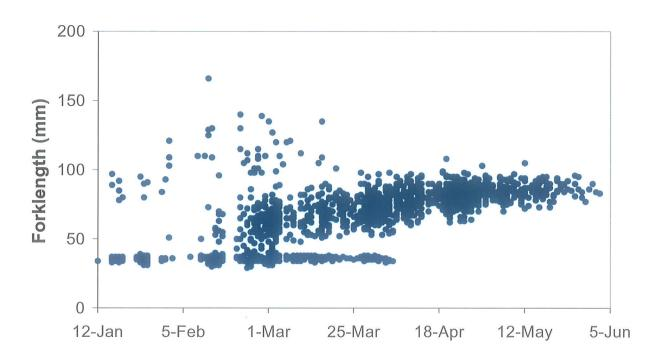
<u>Name</u>	Organization
Tim Ford	TID/MID
Robert Nees	TID
Roger Masuda	TID
Bill Johnston	MID
Ron Yoshiyama	CCSF
Rick Burmester	USFWS
Noah Hume	Stillwater Sciences
Allison Boucher	FOT
Stacy Li	NMFS (phone)
Patrick Koepele	TRT (phone)

2007 Chinook Catch at Waterford and Tuolumne River Flow at La Grange





Individual Lengths of Chinook Captured at Waterford - 2007



Weekly Average, Minimum and Maximum Lengths of Juvenile Chinook at Waterford

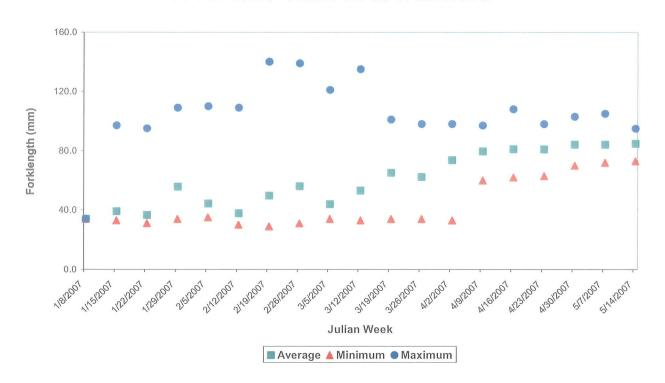


TABLE 1

Tuolumne River Flow Schedule

SCHEDULE FOR 2007 - 2008 Fish Flow Year

		T T	BASE	FLOW		Г	PI	JLSE FI	OW	ADD	ITIONAL	FLOW	TOTAL	FERC FLOW
D	ATE	Number of	DAGE	ILOW	ACCUM.	-	1	/LUL II	ACCUM.	ADD	ITIONAL	ACCUM.	TOTAL	ACCUM.
From:	To:	DAYS	CFS	AF	A.F.		CFS	AF	A.F.	CFS	AF	A.F.	CFS	A.F.
15-Apr-2007	15-Apr-2007	1	150	298	298	ı	100	198	198	0	0	0	250	496
16-Apr-2007	16-Apr-2007	1	150	298	595	 	100	198	397	0	0	0	250	992
17-Apr-2007	17-Apr-2007	1	150	298	893	-	100	198	595	0	0	0	250	1,488
18-Apr-2007	18-Apr-2007	i il	150	298	1,190	 	100	198	793	0	0	0	250	1,983
		1	150	298		-	100	198	992	0	0	0	250	2,479
19-Apr-2007	19-Apr-2007	 			1,488	 								
20-Apr-2007	20-Apr-2007	1	150	298	1,785		392	778	1,770	56	111	111	599	3,667
21-Apr-2007	21-Apr-2007	1	150	298	2,083	-	392	778	2,548	56	111	223	599	4,854
22-Apr-2007	22-Apr-2007	1	150	298	2,380		392	778	3,327	56	111	334	599	6,041
23-Apr-2007	23-Apr-2007	1	150	298	2,678	L	392	778	4,105	56	111	446	599	7,229
24-Apr-2007	24-Apr-2007	1	150	298	2,975	L	392	778	4,883	56	111	557	599	8,416
25-Apr-2007	25-Apr-2007	1	150	298	3,273		392	778	5,662	56	111	669	599	9,603
26-Apr-2007	26-Apr-2007	1	150	298	3,570		392	778	6,440	56	111	780	599	10,791
27-Apr-2007	27-Apr-2007	1	150	298	3,868	Γ	392	778	7,218	56	111	892	599	11,978
28-Apr-2007	28-Apr-2007	1	150	298	4,165	Γ	392	778	7,997	56	111	1003	599	13,165
29-Apr-2007	29-Apr-2007	1	150	298	4,463	Ī	285	566	8,563	41	81	1084	476	14,110
30-Apr-2007	30-Apr-2007	1	150	298	4,760	ľ	196	389	8,952	28	56	1140	374	14,853
01-May-2007	01-May-2007	1	150	298	5,058	ŀ	107	212	9,164	15	30	1171	272	15,393
02-May-2007	02-May-2007	1	150	298	5,355	F	107	212	9,377	15	30	1201	272	15,933
03-May-2007	03-May-2007		150	298	5,653	 -	107	212	9,589	15	30	1231	272	16,473
			150			F					30			
04-May-2007	04-May-2007			298	5,950	-	107	212	9,801	15		1262	272	17,013
05-May-2007	05-May-2007	1	150	298	6,248		107	212	10,013	15	30	1292	272	17,554
06-May-2007	06-May-2007		150	298	6,545		107	212	10,226	15	30	1323	272	18,094
07-May-2007	07-May-2007	1	150	298	6,843	l L	107	212	10,438	15	30	1353	272	18,634
08-May-2007	08-May-2007	1	150	298	7,140		107	212	10,650	15	30	1383	272	19,174
09-May-2007	09-May-2007	1	150	298	7,438		107	212	10,863	15	30	1414	272	19,714
10-May-2007	10-May-2007	1	150	298	7,736		107	212	11,075	15	30	1444	272	20,255
11-May-2007	11-May-2007	1	150	298	8,033	lΓ	196	389	11,464	28	56	1500	374	20,997
12-May-2007	12-May-2007	1	150	298	8,331		285	566	12,030	41	81	1581	476	21,942
13-May-2007	13-May-2007	1	150	298	8,628		392	778	12,808	56	111	1693	599	23,129
14-May-2007	14-May-2007	1	150	298	8,926	l	392	778	13,587	56	111	1804	599	24,316
15-May-2007	15-May-2007	1	150	298	9,223	lt	392	778	14,365	56	111	1916	599	25,504
16-May-2007	16-May-2007	1	150	298	9,521	lŀ	392	778	15,143	56	111	2027	599	26,691
17-May-2007	17-May-2007	 	150	298	9,818	l 1	392	778	15,922	56	111	2139	599	27,878
		1	150	298	10,116	l	392	778	16,700	56	111	2250	599	29,066
18-May-2007	18-May-2007					l	392				111		599	
19-May-2007	19-May-2007	1	150	298	10,413	1 -		778	17,478	56		2362		30,253
20-May-2007	20-May-2007	1	150	298	10,711		392	778	18,257	56	111	2473	599	31,440
21-May-2007	21-May-2007	1	150	298	11,008		400	793	19,050	0	0	2,473	550	32,531
22-May-2007	22-May-2007	1	150	298	11,306		275	545	19,596	0	0	2,473	425	33,374
23-May-2007	23-May-2007	1	150	298	11,603		175	347	19,943	0	0	2,473	325	34,019
24-May-2007	24-May-2007	1	150	298	11,901		75	149	20,091	0	0	2,473	225	34,465
25-May-2007	25-May-2007	1	150	298	12,198		0	0	20,091	0	0	2,473	150	34,763
26-May-2007	26-May-2007	1	150	298	12,496	lΓ	0	0	20,091	0	0	2,473	150	35,060
27-May-2007	27-May-2007	1	150	298	12,793		0	0	20,091	0	0	2,473	150	35,358
28-May-2007	28-May-2007	1	150	298	13,091	1 1	0	0	20,091	0	0	2,473	150	35,655
29-May-2007	29-May-2007	1	150	298	13,388	1 1	0	0	20,091	0	0	2,473	150	35,953
30-May-2007	30-May-2007	1	135	268	13,656	1 1	0	0	20,091	0	0	2,473	135	36,221
31-May-2007	31-May-2007	1	100	198	13,855	1 1	0	0	20,091	20	40	2,513	120	36,459
01-Jun-2007	01-Jun-2007	1	80	159	14,013	1 1	0	0	20,091	25	50	2,562	105	36,667
02-Jun-2007	01-Jun-2007	 	75	149	14,013	1 }	0	0	20,091	20	40	2,602	95	36,855
						1 }		0		35	69		-	
03-Jun-2007	03-Jun-2007	1	60	119	14,281		0		20,091	-		2,671	95	37,044
04-Jun-2007	04-Jun-2007	1	50	99	14,380		0	0	20,091	45	89	2,761	95	37,232
05-Jun-2007	30-Jun-2007	26	50	2,579	16,959		0	0	20,091	45	2,321	5,081	95	42,131
01-Ju1-2007	31-Jul-2007	31	50	3,074	20.033		0	0	20,091	45	2,767	7,848	95	47,973
01-Aug-2007			50	3,074	23,107	L	0	0	20,091	45	2,767	10,615	95	53,814
01-Sep-2007	30-Sep-2007		50	2,975	26,083] [0	0	20,091	45	2,678	13,293	95	59,467
01-Oct-2007	13-Oct-2007	13	100	2,579	28,661		0	0	20,091	25	645	13,937	125	62,690
14-Oct-2007	15-Oct-2007		100	397	29,058	1	0	0	20,091	25	99	14,037	125	63,186
16-Oct-2007			150	3,273	32,331	1 1	0	0	20,091	0	0	14,037	150	66,459
27-Oct-2007	28-Oct-2007		150	595	32,926	1 1	0	0	20,091	0	0	14,037	150	67,054
29-Oct-2007	29-Oct-2007		150	298	33,223	1 1	0	0	20,091	0	0	14,037	150	67,351
30-Oct-2007	30-Oct-2007		150	298	33,521	1 1	0	0	20,091	0	0	14,037	150	67,649
31-Oct-2007			150	298	33,818	1 1	0	0	20,091	0	0	14,037	150	67,946
													-	
01-Nov-2007			150	4,760	38.579		0	0	20,091	0	0	14,037	150	72,707
17-Nov-2007	30-Nov-2007		150	4,165	42,744		0	0	20,091	0	0	14,037	150	76,872
01-Dec-2007			150	9,223	51,967		0	0	20,091	0	0	14,037	150	86,095
01-Jan-2008			150	9.223	61,190	1 1	0	0	20,091	0	0	14,037	150	95,318
01-Feb-2008			150		69,818] [0	0	20,091	0	0	14,037	150	103,946
01-Mar-2008	31-Mar-2008	31	150	9,223	79,041	j [0	0	20,091	0	0	14,037	150	113,169
01-Apr-2008	14-Apr-2008	14	150	4,165	83,207		0	0	20,091	0	0	14,037	150	117,335
No. of down			(April 15 through A			- '		-	•	•				

No. of days

1 cfs day = 1.983471 acre-feet (af) Notes: 1. Based on 60-20-20 Index is 2,043,183

July 31, 1996 FERC Order Flow Interpolated as 119,360 AF fish flow year requirement.

2. The pulse flows are a target that represents a daily average.

366 (April 15 through April 14)



CIVIL ENGINEERING DEPARTMENT M E M O R A N D U M

TO: TRTAC FROM: Wilton Fryer DATE: 14 June 2007

RE: Restoration Projects - Status Update

<u>Project</u> Funding Status

Active Projects:

Fine Sediment Full The Gasburg Creek restoration construction went out for a

second round of bids in March 2007. The bids came in higher than the 2006 bids. The new bids had been set up to allow portions of the project to be deleted to get down to available funds. A contract has been awarded to Seam Smith and the

work will be starting 18 June 2007.

La Grange Gravel Full The Infusion Project, with all the amendment changes in

place, went before the CBDA-ERPIAM in November and December 2006 and again in March 2007. The amendment was then scheduled for formal approval on 17 May 2007. However, the amendment was pulled from the agenda by DFG

on 15 May and there is no clear idea of what will happen next.

We had been working closely with DFG / 4-Pumps to use their

permits and our CSMP designs and modeling for the Reclamation Board permit such that we would be able to start some of our infusion work this summer. With cancellation of the amendment we had to suspend the joint effort with DFG.

We have not heard the impacts this has had on the remainder of the 4-Pumps work, but it is expected to complicate them completing their permits for this the last year of the 4-Pumps

funding.

MJ Ruddy none All the project (Federal) funds were withdrawn by AFRP and

CBDA effective 30 June 06 and 31 March 06 respectively. A Warner Deardorff amendment request was submitted on 24 May 2007 that included a redesign of the MJ Ruddy project with lower floodway benches that are considered to be more conducive to fry & smolt rearing. This was a design change

approved and funded by AFRP. Processing of this request would be predicated on the contract being issued for the initial Warner-Deardorff Project. See next.

Warner-Deardorff Uncertain

The status of obtaining a contract for the \$10.8M in CBDA Prop 204 funds originally awarded for Phase II work remains uncertain. However, DFG has indicated that the funds have not been withdrawn from the project. On 24 May 2007 a request was submitted to DFG asking that they now complete the award of the contract that they requested CBDA to suspend in June 2006 only until completion of the transition to DFG administration of the ERP funds. The submittal package included the completed ERP Science Panel directed action & response, the 90% drawings for the original Warner-Deardorff plans, and the 30% level of redesign that included the lowered floodway benches on the MJ Ruddy Project along with the lower bench configuration for the Warner-Deardorff Project. The 30% redesign work had been paid for by AFRP before their portion of the Warner-Deardorff Phase I funding ran out.

Completed Projects:	(No Changes)	
SRP 10	Partial	This project was split into two phases by CBDA and only design and modeling funded under Phase I. No Phase II funding for acquisition and construction has ever been identified. The Phase I work was completed in June 2006 and the project funding closed for Phase I. The landowner has been informed there is no foreseeable Phase II funding.
SRP 9	Full	Construction completed, revegetation planted and maintained for two years, and final replacement planting completed in December 2003. NOC filed March 2003.
SRP 10 Dike	Full	Construction complete. NOC filed March 2003.
7\11 Segment	Full	Construction complete with remaining revegetation planted in December 2003. 7\11 Materials NOC filed March 2003. HART NOC filed May 2004. A separate limited irrigation & maintenance agreement is in place for 2004, funded by MWD.
Design Manual	Full	Completed with Final Report submitted 26 February 2004.
Course Sediment	Full	Report was completed with modifications on methods and techniques to protect existing salmonid habitats during implementation. The CBDA Science Panel has accepted the

CSMP as part of their acceptance of the LG Sediment Infusion Project.

RM 43 Full

The Project was completed in September 2005 and post project monitoring was started in time for this year's salmon run.

Tim Ford - Fwd: we're moving

From:

Tim Ford

To:

TRTAC LIST 2-2007

Date: Subject: Fwd: we're moving

6/12/2007 9:23:33 AM

To TRTAC list as requested

>>> "Allison Boucher" <boucher.a@comcast.net> 6/9/2007 11:55 AM >>> Tim,

Please forward this email to the TRTAC group.

Dave and I are taking a sabatical for a few years. We're moving to Bend, OR where Dave has a position that is one week on and one week off--the best kind of half time. I have closed my practice and am retired.

The Friends of the Tuolumne will continue its efforts for the river in every way. Our Board of Directors is supportive of our temporary leave of absence and we will continue to travel to Modesto for select meetings throughout the year.

Bobcat Flat, one of our active projects, is seeking funds to place additional gravel in the river to create spawning and rearing habitat immediately downstreem of Rivermile 43. We need approximately \$1 million for engineering, permits, construction, and monitoring. Any help or support you can provide will be greatly appreciated.

Dave and I expect to move back to the area in time for the FERC relicensing in 2015. And, of course, we will remain active in the current 10 year review with FERC.

Necessary info:

Phone: 209-471-0476 Phone: 541-306-6887

Address: 1900 NE 3rd, Ste 106 #314

Bend, OR 97701

Please feel free to call anytime.

I am giving a tour of the Bobcat Flat completed construction on Friday, June 22 at 9:30 am and we will tour Grayson River Ranch after lunch. You are all welcome to come.

Dave and Allison Boucher

TUOLUMNE RIVER TECHNICAL ADVISORY COMMITTEE

Don Pedro Project - FERC License 2299

MODESTO IRRIGATION DISTRICT
TURLOCK IRRIGATION DISTRICT
CITY & COUNTY OF SAN FRANCISCO
CALIFORNIA DEPARTMENT OF FISH & GAME
U. S. FISH & WILDLIFE SERVICE



333 East Canal Drive Turlock, CA 95381-0949 Phone: (209) 883-8275 Fax: (209) 656-2180 Email: tjford@tid.org

TECHNICAL ADVISORY COMMITTEE MEETING

13 September 2007 9:30 AM Turlock Irrigation District, Lunch Room (2nd floor)

DRAFT AGENDA

- 1. Introduction Comments on draft agenda
- 2. Items since June 2007 meeting
 - A. Review material list
- 3. General Update
 - A. Data and report status
 - B. Agency and NGO updates
 - C. Monitoring update completed and planned activities
 - D. Restoration status
- 4. River operations and forecasts Flow schedule
- 5. Additional items
- 6. Next meeting and topics:
 - 13 December at TID

(see also information at TRTAC website: http://tuolumnerivertac.com/)

Tim Ford - September 13 TRTAC meeting

From: Tim Ford

To: fwm; TRTAC LIST 2-2007 **Date:** 9/7/2007 10:45:22 AM

Subject: September 13 TRTAC meeting

To TRTAC list:

The next TRTAC meeting is Thursday, September 13 at TID, 9:30 AM. Attached is the restoration project update from Wilton Fryer. Other meeting material and updates since the June meeting already posted at the TRTAC website (http://tuolumnerivertac.com/) include:

- Meetings
 - June 2007 TRTAC meeting summary and handouts
 - September 2007 TRTAC meeting agenda and material list
- Correspondence
 - Filings about flow schedules
 - Filings about study plan
 - Filings about August FERC public meeting
- Documents
 - 2007 Tuolumne Screw Trap Data Report
- Data
 - 2007 Feb-Aug thermograph data
 - 2007 Jun/Jul snorkel data
 - Final 2007 screw trap update
 - Update of basin monitoring newsletter
- Participants
 - List has been updated

Tim Ford, Aquatic Biologist Turlock Irrigation District 333 E. Canal Drive Turlock, CA 95380 209-883-8275 Phone 209-656-2180 FAX

TUOLUMNE RIVER TECHNICAL ADVISORY COMMITTEE

Don Pedro Project - FERC License 2299

MODESTO IRRIGATION DISTRICT
TURLOCK IRRIGATION DISTRICT
CITY & COUNTY OF SAN FRANCISCO
CALIFORNIA DEPARTMENT OF FISH & GAME
U. S. FISH & WILDLIFE SERVICE



333 East Canal Drive Turlock, CA 95381-0949 Phone: (209) 883-8275 Fax: (209) 656-2180 Email: tjford@tid.org

TECHNICAL ADVISORY COMMITTEE MEETING

13 September 2007 9:30 AM Turlock Irrigation District, Lunch Room (2nd floor)

Final Summary

- 1. Introduction and comments on draft agenda
 - DFG would not be attending per message to Wilton Fryer/TID
 - Cindy Charles of Golden West Women Flyfishers (GWWF) was attending for the first time
 - Flow schedule review would be first update topic discussed
- 2. Items since June 2007 meeting
 - A. Comments on material list the items listed since June were reviewed (meetings, correspondence, documents, data, participant list) all available at website
- 3. General Updates
 - A. Data and report status
 - 2007 Screw trap data report has been posted
 - Snorkel and thermograph data has been posted
 - B. Agency and NGO updates
 - GWWF Members fish the Tuolumne and are interested in summer temperature conditions for trout; further review of recent data should be made
 - C. Monitoring update
 - Another snorkel survey will be done later in the month
 - Invertebrate sampling was done in late July
 - D. Restoration update
 - Handout of updated TRTAC project status from Fryer (TID) was reviewed:
 - i. Gasburg Project to be completed by December, but CDFG has IDed some issues about prior work
 - ii. Gravel addition project: the amendment is now waiting for a new CDFG

- evaluation report to be completed by the end of the year. Even if approved, that could cause more delay of another year to 2009
- iii. Warner-Deardorff and Ruddy Reach channel restoration projects are also stalled until the new CDFG evaluation report

4. River operations and forecasts – Flow schedule

- Current schedule went from 95 cfs to 76 cfs on 11 September to adjust to final volume; another schedule letter was sent out
- Ford provided a PowerPoint/handout review of flow schedule determination process
- Dry years under current system since 1995 were 2001-2004 and 2007 (driest)
- Year types, volumes, and seasonal allocations, including scheduling of interpolation volumes, were reviewed
- Review of basin index forecasts (50% and 90%) and schedule volume changes over time was done for 2004 and 2007
- Changes in the 2007 50% and 90% volumes relative to schedule year types were reviewed
- Examples of other dry year fall flow schedules were provided; NMFS is coordinating with other agencies regarding if a fall pulse flow allocation is recommended

5. Additional items

• Question from Burmester of pulse flow effects on low DO conditions at Stockton in the Deep Water Ship Channel; Hume thought about 2,000 cfs at Vernalis would increase DO; it was noted that some salmon seemed to even get past low DO, perhaps by another migration route, such as Old River before barrier placement.

6. Next meetings and topics

• 13 December, starting at 9:30 AM at TID

FERC 2299 TRTAC Meeting 13 September 2007

<u>Name</u>	<u>Organization</u>
Tim Ford	TID/MID
Robert Nees	TID
Roger Masuda	TID
Wes Monier	TID
Debbie Liebersbach	TID
Walter Ward	MID
Bill Sears	CCSF
Ron Yoshiyama	CCSF
Rick Burmester	USFWS
Noah Hume	Stillwater Sciences
Cindy Charles	Golden West Women Flyfishers



CIVIL ENGINEERING DEPARTMENT M E M O R A N D U M

TO: TRTAC FROM: Wilton Fryer

DATE: 13 September 2007

RE: Restoration Projects - Status Update

<u>Project</u> Funding Status

Active Projects:

Fine Sediment Full The earthwork portion of the Gasburg Creek restoration

construction was completed on 31 July and it looks great. Revegetation is scheduled for November. After the construction was finished, DFG, as contract manager, has raised procedural questions on how the Gasburg Creek construction elements have been changed since the project was first proposed. For example: the addition of upstream erosion sites as a DFG condition for building the original

lower site on DFG lands

La Grange Gravel Full There has been no change in the status of the Gravel Infusion

Project since the ERP amendment was pulled from the agenda by DFG on 15 May. This also effectively stopped work on the associated DFG - 4-Pumps project in the same reach of the

river

We are waiting for the DFG to complete an assessment report for restoration projects on the Merced & Tuolumne Rivers that

is due out at the end of December. DFG has indicated they will not consider the amendment until after this assessment report is completed and its findings accepted. However, if there is to be infusion work done in the summer of 2008 it will be necessary to restart work on the required state & federal

permits in October 2007.

MJ Ruddy none No Change in project status. All the project (Federal) funds

were withdrawn by AFRP and CBDA effective 30 June 06 and 31 March 06 respectively. A Warner Deardorff amendment request was submitted on 24 May 2007 that included a redesign of the MJ Ruddy project with lower

floodway benches that are considered to be more conducive to

fry & smolt rearing. This was a design change approved and funded by AFRP. Processing of this request would be predicated on the contract being issued for the initial Warner-Deardorff Project. See next.

Warner-Deardorff Uncertain

No change in project status. The status of obtaining a contract for the \$10.8M in CBDA Prop 204 funds originally awarded for Phase II work remains uncertain. However, DFG has indicated that the funds have not been withdrawn from the project. On 24 May 2007 a request was submitted to DFG asking that they now complete the award of the contract that they requested CBDA to suspend in June 2006 only until completion of the transition to DFG administration of the ERP funds. The submittal package included the completed ERP Science Panel directed action & response, the 90% drawings for the original Warner-Deardorff plans, and the 30% level of redesign that included the lowered floodway benches on the MJ Ruddy Project along with the lower bench configuration for the Warner-Deardorff Project. The 30% redesign work had been paid for by AFRP before their portion of the Warner-Deardorff Phase I funding ran out.

Completed Projects:	(No Changes)	
SRP 10	Partial	This project was split into two phases by CBDA and only design and modeling funded under Phase I. No Phase II funding for acquisition and construction has ever been identified. The Phase I work was completed in June 2006 and the project funding closed for Phase I. The landowner has been informed there is no foreseeable Phase II funding.
SRP 9	Full	Construction completed, revegetation planted and maintained for two years, and final replacement planting completed in December 2003. NOC filed March 2003.
SRP 10 Dike	Full	Construction complete. NOC filed March 2003.
7\11 Segment	Full	Construction complete with remaining revegetation planted in December 2003. 7\11 Materials NOC filed March 2003. HART NOC filed May 2004. A separate limited irrigation & maintenance agreement is in place for 2004, funded by MWD.
Design Manual	Full	Completed with Final Report submitted 26 February 2004.
Course Sediment	Full	Report was completed July 2004, with modifications on methods and techniques to protect existing salmonid habitats during implementation. The CBDA Science Panel has

accepted the CSMP as part of their acceptance of the LG Sediment Infusion Project.

RM 43 Full

The Project was completed in September 2005 and post project monitoring was started in time for this year's salmon run.

trtac\meetings02\RestProjUpdate%2013Sep07[1].doc

Review of "Dry" Year Flow Schedules

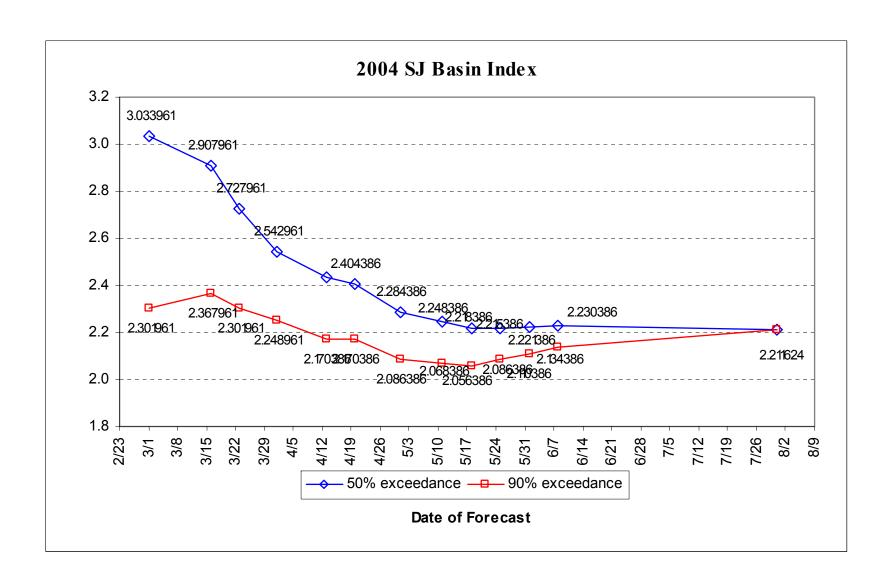
 Drier years since 1995 have been 2001,2002, 2003, 2004, and 2007

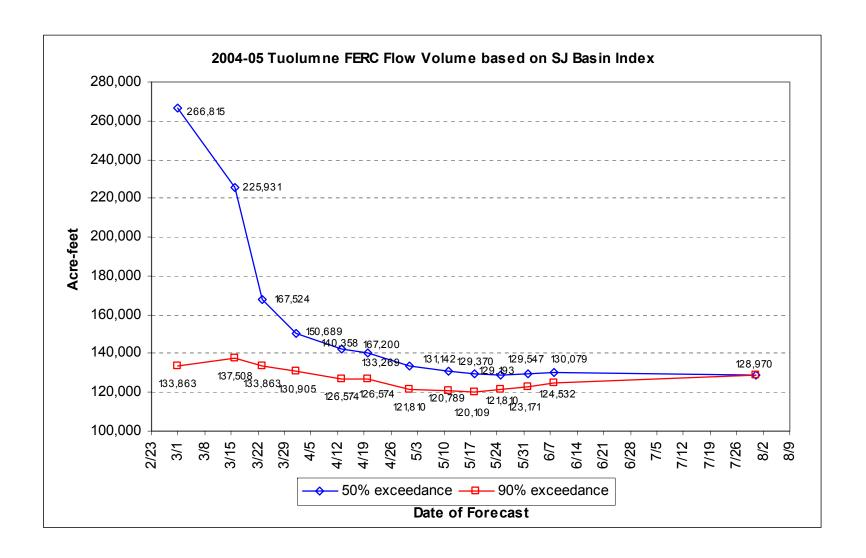
TUOLUMNE FERC SETTLEMENT AGREEMENT FLOW SCHEDULE

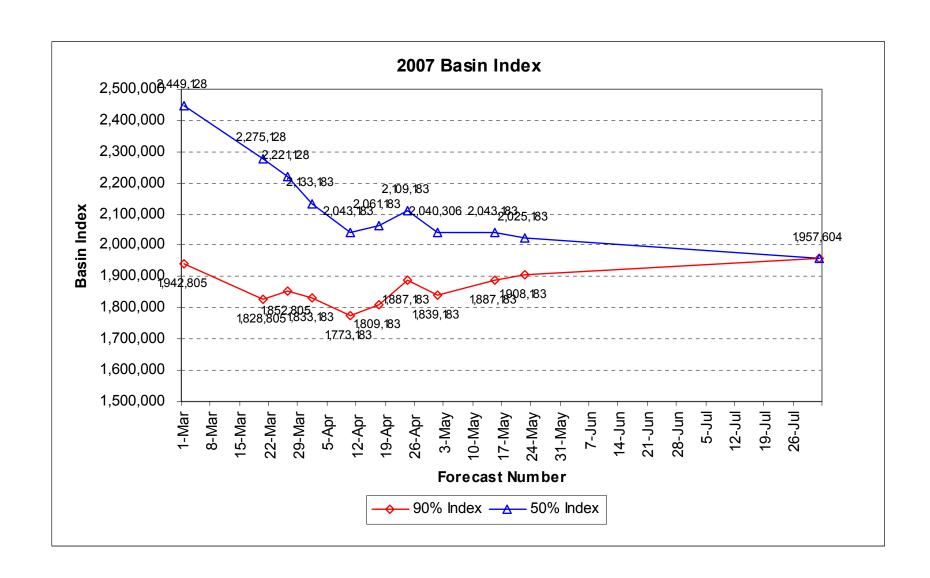
Schedule	Days	Critical & Below		Median Critical		Intermediat C-D	Đ	Median Dry	y	Intermedial D-BN	tė	Median Below Normal		Intermediat BN-AN	*
Occurrence		6.4%		8.0%		6.1%		10.8%		9.1%		10.3%		15.5%	
Oct 1 - 15	15	100	cfs	100	cfs	150	cfs	150	cfs	180	cfs	200	cfs	300	cfs
		2,975	ac-ft	2,975	ac-ft	4,463	ac-ft	4,463	ac-ft	5,355	ac-ft	5,950	ac-ft	8,926	ac-ft
Attraction Pulse Flow		none		none		none		none		1,676	as-ft	1,738	ac-ft	5,950	ac-ft
Oct 16 - May 31	228	150	cfs	150	cfs	150	cfs	150	cfs	180	cfs	175	cfs	300	cfs
		67,835	ac-ft	67,835	ac-ft	67,835	ac-ft	67,835	ac-ft	81,402	ac-ft	79,140	ac-ft	135,669	ac-ft
Outmigration Pulse Flow		11,091	ac-ft	20,091	ac-ft	32,619	ac-ft	37,080	ac-ft	35,920	ac-ft	60,027	ac-ft	89,882	ac-ft
June 1 - Sept 30	122	50	cf8	50	cfs	50	cfs	75	cfs	75	ofs	75	ofs	250	cfs
		12,099	ac-ft	12,099	ac-ft	12,099	ac-ft	18,149	ac-ft	18,149	ac-ft	18,149	ac-ft	60,496	ac-ft
Volume (ac-ft)	365	94,000		103,000		117,016		127,507		142,502		165,002		300,923	
Basin Index Thres	hold	•	-	1,47	6	2.00	2	2.18	7	2.44	1	2.72	0	3.18	3

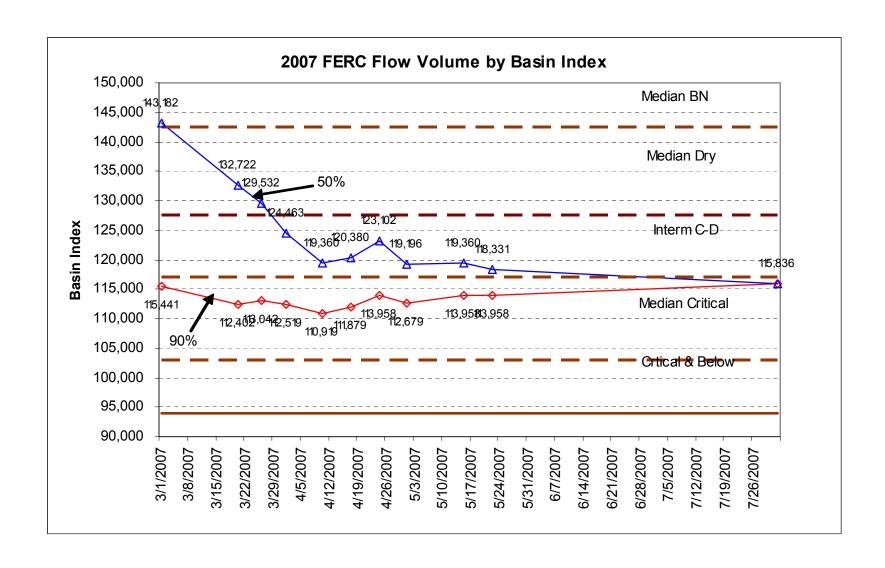
(calc. through WY2008)

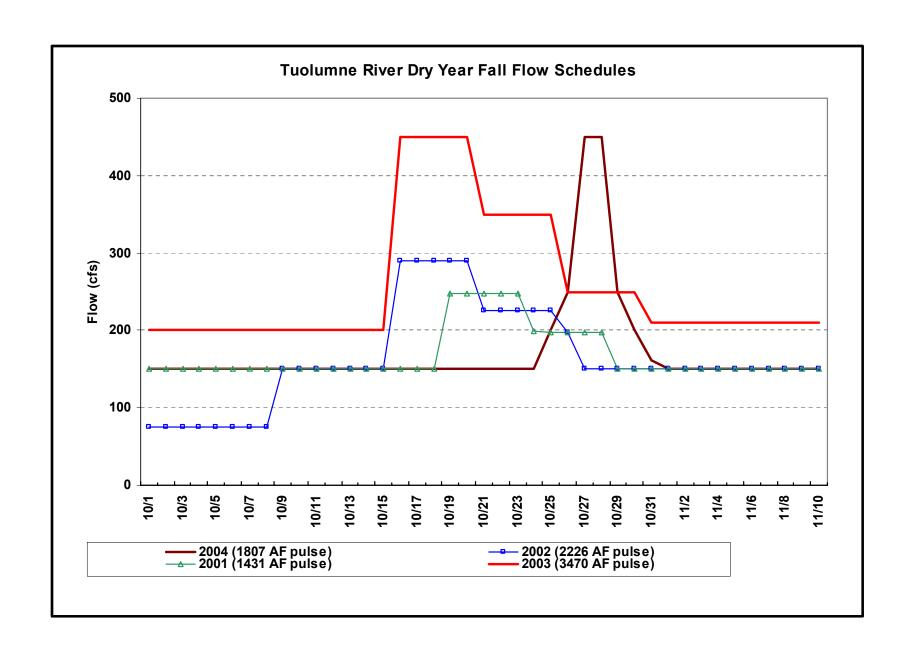
Draft - Tuolur	ımne River FERC	J Flow Volu	mes								
Article 37		1		1	Base Annual	. '	Spring Pulse		Fall Pulse	,	
Fish Flow	Initial Flow	Final Fish		(Volume per	Final Amount	Volume per	Scheduled	Volume per	,	
Year (4/15-	Volume Used	Flow	Final Article 37 Year	SJ Basin	Final Year	of Interpolation	Final Year	Spring Pulse	Final Year	Scheduled Fall	Period of Interpolation
4/14)	in April	Volume	Туре	Index	Туре	Water (AF)	Type	Volume	Туре	Pulse Volume	Water
1996-1997	NA	300,923	Intermediate AN-W	4,119,611					7		
1997-1998	300,923	300,923	Intermediate AN-W	4,130,248							
1998-1999	300,923	300,923	Median Wet/Max	5,655,738							
1999-2000	300,923	300,923	Intermediate BN-AN	3,590,923							
2000-2001	300,923	300,923	Intermediate BN-AN	3,381,658							
2001-2002	128,660	128,780	Median Dry	2,205,000	127,507	1,273	37,060	36,902	0	1,431	Fall Pulse
2002-2003	147,763	136,466	Median Dry	2,337,853	127,507	8,959	37,060	42,684	0	2,226	Spring & Fall Pulse
2003-2004	126,064	192,859	Median Blw Normal	2,813,796	165,002	27,857	60,027	32,619	1,736	3,470	Late May to April
2004-2005	140,373	128,970	Median Dry	2,213,884	127,507	1,463	37,060	35,514	0	1,807	Summer, Fall Pulse
2005-2006	300,923	300,923	Median Wet/Max	4,753,642							
2006-2007	300,923	300,923	Median Wet/Max	5,899,081							
2007-2008	110,919	115,836	Median Critical	1,957,604	103,000	12,836	20,091	22,564	0	?	Spring Pulse, Summer











TUOLUMNE RIVER TECHNICAL ADVISORY COMMITTEE

Don Pedro Project - FERC License 2299

MODESTO IRRIGATION DISTRICT
TURLOCK IRRIGATION DISTRICT
CITY & COUNTY OF SAN FRANCISCO
CALIFORNIA DEPARTMENT OF FISH & GAME
U. S. FISH & WILDLIFE SERVICE



333 East Canal Drive Turlock, CA 95381-0949 Phone: (209) 883-8275 Fax: (209) 656-2180 Email: tjford@tid.org

TECHNICAL ADVISORY COMMITTEE MEETING

13 December 2007 9:30 AM Turlock Irrigation District, Lunch Room (2nd floor)

DRAFT AGENDA

- 1. Introduction
- 2. Comments on agenda; approve prior meeting summary (at http://tuolumnerivertac.com/)
- 3. General Update
 - A. Items since last meeting
 - B. Data/report status
 - C. Agency/NGO updates
 - D. Monitoring update
 - E. Restoration and gallery project status
- 4. River operations and forecasts
- 5. Additional items
- 6. 2008 meeting dates

TUOLUMNE RIVER TECHNICAL ADVISORY COMMITTEE

Don Pedro Project - FERC License 2299

MODESTO IRRIGATION DISTRICT
TURLOCK IRRIGATION DISTRICT
CITY & COUNTY OF SAN FRANCISCO
CALIFORNIA DEPARTMENT OF FISH & GAME
U. S. FISH & WILDLIFE SERVICE



333 East Canal Drive Turlock, CA 95381-0949 Phone: (209) 883-8275 Fax: (209) 656-2180 Email: tjford@tid.org

TECHNICAL ADVISORY COMMITTEE MEETING

13 December 2007 9:30 AM Turlock Irrigation District, Lunch Room (2nd floor)

Draft Summary

1. Introduction

- No agencies or NGOs were present FWS had called to say they could not attend
- Beth Chasnoff is new staff with Stillwater Sciences

2. Comments on draft agenda - none

A. Sep meeting summary was approved with minor wording change to Item 5

3. General Updates

A. Items since last meeting: the material list was reviewed

B. Data/report status

- 2007 FERC report will have usual technical reports from monitoring programs (screw traps, seine/snorkel, thermographs, spawning survey)
- Invertebrate samples from 2005 and 2007 will be ID'ed and a report included if completed in time (by late March)
- Other reports may be included as available
- Seine/snorkel report posted to website and available for comment

C. Agency and NGO updates

None present

D. Monitoring update

- Nothing heard from CDFG since March2007 on TRTAC monitoring grant
- Snorkel survey was done in September
- Spawning surveys through November by CDFG indicate very low runs in all three San Joaquin tributaries
- Anticipate for now continuation of 2007 monitoring activities in 2008, depending

on pending FERC determination; likely that any acoustic study would start in 2009 due to extended lead time involved

- E. Restoration and gallery project status
 - Handout of updated TRTAC project status from Fryer (TID) was reviewed:
 - Gasburg Project still has several issues as CDFG removed amendment approval from CALFED meeting agenda in Nov2007; planting by CDFG may not be done as a result
 - ii. Gravel addition project: nothing new since CDFG removed amendment approval from the CALFED meeting agenda in May2007.
 - iii. Warner-Deardorff and Ruddy Reach: nothing new; CDFG has not responded to funding request submitted in May2007
 - Gallery project could begin in 2010 at earliest and operation may depend on several factors
- 4. River operations and forecasts
 - Current minimum flow schedule is 150 cfs through mid-April
 - No pulse flow was allocated by fishery agencies; high pulses went made on Stanislaus and Merced Rivers
 - Ford provided some handouts
 - o Precipitation to date is below average, mainly due to very dry November
 - o Dec 1 DWR basin index forecast was critical at 50%

5. Additional items

- Some discussion of Water Temperature Model status of progress will be checked
- 6. 2008 meeting dates
 - Same as 2007, 2nd Thursday of Mar, Jun, Sep, Dec starting at 9:30 AM at TID

FERC 2299 TRTAC Meeting 13 December 2007

<u>Name</u>	Organization
Tim Ford	TID/MID
Roger Masuda (phone)	TID
Walter Ward	MID
Bill Sears	CCSF
Ron Yoshiyama	CCSF
Noah Hume	Stillwater Sciences
Beth Chasnoff	Stillwater Sciences



CIVIL ENGINEERING DEPARTMENT M E M O R A N D U M

TO: TRTAC FROM: Wilton Fryer

DATE: 12 December 2007

RE: Restoration Projects - Status Update

Project Funding Status

Active Projects:

Fine Sediment Full

The earthwork portion of the Gasburg Creek restoration construction was completed on 31 July. After the construction DFG raised procedural questions regarding transferring of funds between tasks. To resolve the issue, an amendment was developed and submitted to the ERP for approval at their 15 Nov 07 meeting. The amendment included a 6 month extension to allow for winter storm water monitoring and completion of the revegetation work. On 14 November the amendment was pulled by DFG. At this time it is uncertain if the amendment will be approved before the contract runs out. Without approval of the amendment DFG has held up reimbursement of \$387,103 in invoices that have been submitted for the construction work. Under the amendment the revegetation task was to be transferred to DFG for completion during the winter. However, with the contract expiring on 31 Dec 07, it appears project funds will not be transferred to DFG for that work.

La Grange Gravel Full

There has been no change in the status of the Gravel Infusion Project since the ERP amendment was pulled from the agenda by DFG on 15 May.

We continue to wait for the DFG to complete an assessment report for restoration projects on the Merced & Tuolumne Rivers that is due out at the end of December. DFG has indicated they will not consider our amendment until after this assessment report is completed and its findings accepted. Informal discussions with DFG staff indicated that DFG has apparently decided against further gravel infusion projects. Given the late date and the lead time required to acquire the

appropriate state and federal permits, renewal of the infusion efforts could not get started until summer of 2009.

MJ Ruddy none

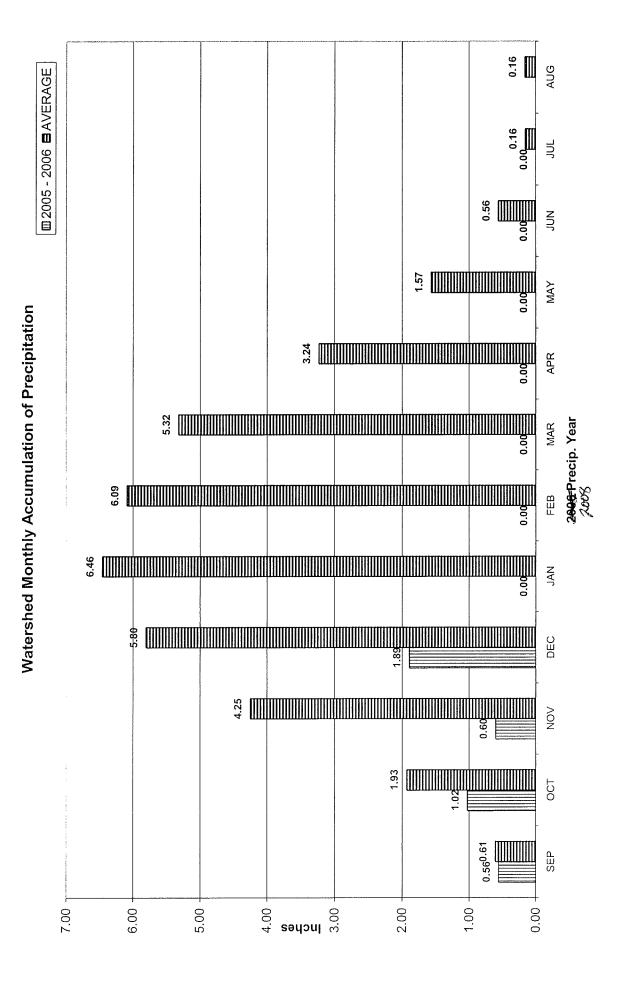
No Change in project status. All the project (Federal) funds were withdrawn by AFRP and CBDA effective 30 June 06 and 31 March 06 respectively. A Warner Deardorff amendment request was submitted on 24 May 2007 that included a redesign of the MJ Ruddy project with lower floodway benches that are considered to be more conducive to fry & smolt rearing. This was a design change approved and funded by AFRP. Processing of this request would be predicated on the contract being issued for the initial Warner-Deardorff Project. See next.

Warner-Deardorff Uncertain

No change in project status. The status of obtaining a contract for the \$10.8M in CBDA Prop 204 funds originally awarded for Phase II work remains uncertain. However, DFG has indicated that the funds have not been withdrawn from the project. On 24 May 2007 a request was submitted to DFG asking that they now complete the award of the contract that they requested CBDA to suspend in June 2006 only until completion of the transition to DFG administration of the ERP funds. The submittal package included the completed ERP Science Panel directed action & response, the 90% drawings for the original Warner-Deardorff plans, and the 30% level of redesign that included the lowered floodway benches on the MJ Ruddy Project along with the lower bench configuration for the Warner-Deardorff Project. The 30% redesign work had been paid for by AFRP before their portion of the Warner-Deardorff Phase I funding ran out.

Completed Projects:	(No Changes)	
SRP 10	Partial	This project was split into two phases by CBDA and only design and modeling funded under Phase I. No Phase II funding for acquisition and construction has ever been identified. The Phase I work was completed in June 2006 and the project funding closed for Phase I. The landowner has been informed there is no foreseeable Phase II funding.
SRP 9	Full	Construction completed, revegetation planted and maintained for two years, and final replacement planting completed in December 2003. NOC filed March 2003.
SRP 10 Dike	Full	Construction complete. NOC filed March 2003.

7\11 Segment	Full	Construction complete with remaining revegetation planted in December 2003. 7\11 Materials NOC filed March 2003. HART NOC filed May 2004. A separate limited irrigation & maintenance agreement is in place for 2004, funded by MWD.
Design Manual	Full	Completed with Final Report submitted 26 February 2004.
Course Sediment	Full	Report was completed July 2004, with modifications on methods and techniques to protect existing salmonid habitats during implementation. The CBDA Science Panel has accepted the CSMP as part of their acceptance of the LG Sediment Infusion Project.
RM 43	Full	The Project was completed in September 2005 and post project monitoring was started in time for this year's salmon run.



water shed rainfall 5.xls

SAN JOAQUIN VALLEY WATER YEAR TYPE INDEX (60-20-20)

Dwobability		Exceedence
LI ODGDITIC	/ OT	-Exceedence

Forecast Date	99%		75%		25%	10%
						
Dec 1, 2007	0.7	1.1	1.5	2.1	2.9	3.8

Water Year Index based on flow in million acre feet

Index = 0.6 * Current Apr-Jul Runoff (1)
+ 0.2 * Current Oct-Mar Runoff (1)
+ 0.2 * Previous Year's Index (2)

Notes:

- (1) Runoff is the sum of unimpaired flow in million acre-feet at:
 Stanislaus River below Goodwin Reservoir (aka inflow to New Melones Res.)
 Tuolumne River below La Grange (aka inflow to New Don Pedro Reservoir)
 Merced River below Merced Falls (aka inflow to Lake McClure)
 San Joaquin River inflow to Millerton Lake
- (2) Maximum 4.5 for previous year index term

Previous Water Year Indices:

2007 = 2.0 60% of average 1977 (Min) = 0.8 26% of average 1983 (Max) = 7.2 219% of average 1956-2005 average = 3.3

Year Type Classification:

Wet Above Normal Below Normal Dry Index based on flow in million acre-feet:

Equal to or greater than 3.8

Greater than 3.1, and less than 3.8

Greater than 2.5, and equal to or less than 3.1 Greater than 2.1, and equal to or less than 2.5

Critical Equal to or less than 2.1

This index, originally specified in the 1995 SWRCB Water Quality Control Plan, is used to determine the San Joaquin Valley water year type as implemented in SWRCB D-1641. Year types are set by first of month forecasts beginning in February. Final determination for San Joaquin River flow objectives is based on the May 1 75% exceedence forecast.

TUOLUMNE FERC SETTLEMENT AGREEMENT FLOW SCHEDULE

Schedule	Days	Critical &		Median		Intermediate	2	Median Dry	F	Informodiato		Modera		1 - 4 - 1	
		Below	misternes aprime y de Mily grants y mily 	Citical		9				Ng-O		Below		BN-AN	b
Occurrence		6.4%		8.0%		6.1%		10.8%		9.1%		10.3%		15.5%	
Oct 1 - 15	ل گ	100	cfs	100	cfs	150 cf	cís	150	cfs	180	cfs	200	cfs	300	cfs
		2,975	ac-ft	2,975	ac-ft	4,463 ac	ac-ft	4,463	ac-ft	5,355	ac-ft	5,950	ac-ft	8,926	ac-ft
Attraction Pulse Flow		none	The state of the s	none		none		none		1,676	ac-ft	1,736	ac-ft	5,950	ac-ft
Oct 16 - May 31	228	150	cfs	150	cfs	150 of	cfs	150	cfs	180	cfs	175	cfs	300	cfs
		67,835	ac-ft	67,835	ac-ft	67,835 ac	ac-ft	67,835	ac-ft	81,402	ac-ft	79,140	ac-ft	135,669	ac-ft
Outmigration Pulse Flow		,- 00, 1,000	ac-fi	20,091	ac-ft	32,619 ac	ac-ft	37,060	ac-ft	35,920	ac-ft	60,027	ac-ft	89,882	ac-ft
June 1 - Sept 30	122	20	cfs	50	cfs	50 af	cfs	75	cfs	75	cfs	75	cfs	250	cfs
		12,099	ac-ft	12,099	ac-fi	12,099 ac	ac-ft	18,149	ac-ft	18,149	ac-ft	18,149	ac-ft	60,496	ac-ft
Volume (ac-ft)	365	94,000		103,000		117,016		127,507		142,502		165,002		300,923	
Basin Index Threshold (calc. through WY2006)	shold Y2006) ১০০০			1.476		2.002		2.187		2.441	_ @\ 	2.720		3.183 %.3%	